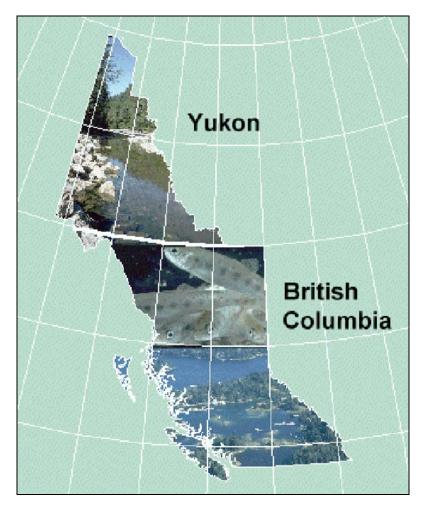
FISHERIES INFORMATION SUMMARY SYSTEM (FISS)

DATA COMPILATION AND MAPPING PROCEDURES

DRAFT 3



October 1997





Fish Habitat Inventory and Information Program

FISHERIES INFORMATION SUMMARY SYSTEM (FISS)

Data Compilation and Mapping Procedures

> DRAFT 3 October 1997

Prepared for

British Columbia Ministry of Environment, Lands and Parks Resources Inventory Branch Victoria, B.C.

and

Fisheries and Oceans Canada Regional Headquarters 400 - 555 West Hastings Vancouver, B.C.

Government Representatives

Gordon Oliphant - MELP Brad Mason - DFO

Prepared by

Barb Desrochers, Enviro-Links 430 Stevens Drive West Vancouver, B.C. V7S 1C6

TABLE OF CONTENTS

CHAPTER 1. INTRODUCTION	1
INTRODUCTION	2
CHAPTER 2. COMPILE NEW FISH AND FISH HABITAT INFORMATION	5
COMPILE NEW FISH AND FISH HABITAT INFORMATION	7
CHAPTER 3. MAP AND GEOREFERENCE FISH AND FISH HABITAT INFORMATION	9
3.1 MAP AND GEOREFERENCE FISH AND FISH HABITAT INFORMATION3.2 MAP FISH AND FISH HABITAT INFORMATION	
 3.3 GEOREFERENCE FISH AND FISH HABITAT INFORMATION	14
3.5 TRANSFER INFO BETWEEN 1:50,000 AND 1:20,000 MAPS CHAPTER 4. COMPLETE STREAM DATA ENTRY FORM	
4.1 COMPLETE STREAM DATA ENTRY FORM	
4.1 COMPLETE STREAM DATA ENTRY FORM	
4.3 STREAM INFORMATION	22
4.4 PROVINCIAL FISHERIES MANAGEMENT OBJECTIVES	
4.5 ENHANCEMENT AND MANAGEMENT ACTIVITIES	
4.6 RESOURCE USE INFORMATION	
4.8 OBSTRUCTIONS	
4.9 LAND USE	
4.10 VALUE AND SENSITIVITY	32
4.11 SPECIES AND STOCK IDENTIFICATION	
4.12 FISH DISTRIBUTION	
4.13 HARVEST AND USE4.14 ESCAPEMENT	
4.14 ESCAPEMENT 4.15 LIFE HISTORY AND TIMING	
CHAPTER 5. COMPLETE LAKE DATA ENTRY FORM	40
5.1 COMPLETE LAKE DATA ENTRY FORM	41
5.2 REFERENCING INFORMATION	
5.3 LAKE INFORMATION	
5.4 PROVINCIAL FISHERIES MANAGEMENT OBJECTIVES	
5.5 ENHANCEMENT AND MANAGEMENT ACTIVITIES5.6 RESOURCE USE INFORMATION	
5.7 FISH PRODUCTION POTENTIAL AND CONSTRAINTS	
5.8 OBSTRUCTIONS	
5.9 LAND USE	
5.10 VALUE AND SENSITIVITY	
5.11 SPECIES AND STOCK IDENTIFICATION	
5.12 FISH DISTRIBUTION 5.13 HARVEST AND USE	
5.14 LIFE HISTORY AND TIMING	
CHAPTER 6. COMPLETE A BIBLIOGRAPHY	
COMPLETE A BIBLIOGRAPHY	

LIST OF FIGURES

FIGURE 1. EXAMPLE OF A COMPLETED "FISH DISTRIBUTION" SECTION OF A STREAM DATA ENTRY FORM	13
FIGURE 2. PROPER LOCATION OF POINTS NEAR TRIBUTARY STREAM MOUTHS	15
FIGURE 3. EXAMPLE OF A COMPLETED SECTION 4.2. REFERENCING INFORMATION	20
FIGURE 4. EXAMPLE OF A COMPLETED SECTION 4.3. STREAM INFORMATION	22
FIGURE 5. EXAMPLE OF A COMPLETED SECTION 4.4. PROVINCIAL FISHERIES MANAGEMENT OBJECTIVES	23
FIGURE 6. EXAMPLE OF A COMPLETED SECTION 4.5. ENHANCEMENT AND MANAGEMENT ACTIVITIES	25
FIGURE 7. EXAMPLE OF A COMPLETED SECTION 4.6. RESOURCE USE INFORMATION.	26
FIGURE 8. EXAMPLE OF A COMPLETED SECTION 4.7. FISH PRODUCTION POTENTIAL AND CONSTRAINTS	
FIGURE 9. EXAMPLE OF A COMPLETED SECTION 4.8. OBSTRUCTIONS	29
FIGURE 10. EXAMPLE OF A COMPLETED SECTION 4.9. LAND USE.	31
FIGURE 11. EXAMPLE OF A COMPLETED SECTION 4.10. VALUE AND SENSITIVITY	32
FIGURE 12. EXAMPLE OF A COMPLETED SECTION 4.11. SPECIES AND STOCK IDENTIFICATION	33
FIGURE 13. EXAMPLE OF A COMPLETED SECTION 4.12. FISH DISTRIBUTION.	35
FIGURE 14. EXAMPLE OF A COMPLETED SECTION 4.13. HARVEST AND USE.	
FIGURE 15. EXAMPLE OF A COMPLETED SECTION 4.14. ESCAPEMENT.	
FIGURE 16. EXAMPLE OF A COMPLETED SECTION 4.15. LIFE HISTORY AND TIMING	
FIGURE 17. EXAMPLE OF A COMPLETED SECTION 5.2. REFERENCING INFORMATION	42
FIGURE 18. EXAMPLE OF A COMPLETED SECTION 5.3. LAKE INFORMATION.	44
FIGURE 19. EXAMPLE OF A COMPLETED SECTION 5.4. PROVINCIAL FISHERIES MANAGEMENT OBJECTIVES	45
FIGURE 20. EXAMPLE OF A COMPLETED SECTION 5.5. ENHANCEMENT AND MANAGEMENT ACTIVITIES	47
FIGURE 21. EXAMPLE OF A COMPLETED SECTION 5.6. RESOURCE USE INFORMATION.	48
FIGURE 22. EXAMPLE OF A COMPLETED SECTION 5.7. FISH PRODUCTION POTENTIAL AND CONSTRAINTS	50
FIGURE 23. EXAMPLE OF A COMPLETED SECTION 5.8. OBSTRUCTIONS	51
FIGURE 24. EXAMPLE OF A COMPLETED SECTION 5.9. LAND USE.	52
FIGURE 25. EXAMPLE OF A COMPLETED SECTION 5.10. VALUE AND SENSITIVITY	53
FIGURE 26. EXAMPLE OF A COMPLETED SECTION 5.11. SPECIES AND STOCK IDENTIFICATION	55
FIGURE 27. EXAMPLE OF A COMPLETED SECTION 5.12. FISH DISTRIBUTION.	56
FIGURE 28. EXAMPLE OF A COMPLETED SECTION 5.13. HARVEST AND USE.	58
FIGURE 29. EXAMPLE OF A COMPLETED SECTION 5.14. LIFE HISTORY AND TIMING	59
FIGURE 30. EXAMPLE OF A COMPLETED BIBLIOGRAPHIC REFERENCE.	63
FIGURE 31. EXAMPLE SCENARIOS FOR MAPPING LOCATIONAL POINTS.	100

LIST OF TABLES

TABLE 1. SPECIAL SITUATIONS AFFECTING THE RECORDING OF POINT "TYPE" AND THE RULES USED TO ADDRESS	
THESE SITUATIONS	14
TABLE 2. CODES FOR DIFFERENT TYPES OF REFERENCES.	64
TABLE 3. GUIDELINES FOR COMPLETING THE WATERSHED/WATERBODY DESCRIPTION DATASHEET.	102
TABLE 4. EXAMPLE OF A COMPLETED WATERSHED/WATERBODY DESCRIPTION DATASHEET.	103

APPENDICES

APPENDIX 1. CONTACTS FOR INFORMATION RESOURCES	67
APPENDIX 2. EXAMPLE OF A FISS MAP	71
APPENDIX 3. FISS MAP SYMBOLS	73
APPENDIX 4. STREAM DATA ENTRY FORM	75
APPENDIX 5. LAKE DATA ENTRY FORM	80
APPENDIX 6. FISS CODES	85
APPENDIX 7. USE OF INTERIM LOCATIONAL IDENTIFIERS	98
APPENDIX 8. ENHANCEMENT AND MANAGEMENT ACTIVITY CODES	104
APPENDIX 9A. B.C. FISH SPECIES CODES: TAXONOMIC GROUPINGS	107
APPENDIX 9B. B.C. FISH SPECIES CODES: ALPHABETICAL BY COMMON NAMES	115
APPENDIX 9C. B.C. FISH SPECIES CODES: ALPHABETICAL BY CODES	122
APPENDIX 10. ACTIVITY CODES FOR CONSTRAINTS OF FISH PRODUCTION OR GENERAL INFORMATION	129
APPENDIX 11. STANDARDS FOR REFERENCING INFORMATION SOURCES	134

Chapter 1. Introduction

Introduction

The Department of Fisheries and Oceans (DFO) and the Ministry of Environment Lands and Parks (MELP) have participated in a joint federal/provincial Fish Habitat Inventory and Information Program (FHIIP) since 1984. The Program was initiated as a result of a recommendation from the Pearse Royal Commission on Pacific Fisheries Policy (Turning the Tide, 1982). The primary goal of FHIIP is to compile a comprehensive inventory of quality, quantity, and productive capability of fish habitats in freshwater, estuarine, and marine systems in British Columbia.

To accomplish this goal a Stream Information Summary System (SISS) was developed. Through SISS, summary level fish habitat information and reference sources for streams in the province of British Columbia and the Yukon Territory were compiled. This information however, was not comprehensive and quickly became outdated.

To address these shortcomings, in 1992, the federal/provincial Resources Inventory Committee (RIC) Aquatic Inventory Task Force was established. The purpose of this task force was to a) determine what information was needed to define and monitor conservation levels for wild fish populations, and b) to protect fish habitat in stream, lake, and foreshore environments. In addition to RIC, other programs such as Forest Renewal BC, the Forest Practices Code, the Corporate Resource Initiative, the DFO Habitat Action Plan and the Fraser River Action Plan indicated that there was a growing need for a comprehensive overview fisheries database. As a result of these initiatives the Fisheries Information Summary System (FISS) was developed.

The FISS database is comprehensive, easily updated and accessible. It provides georeferenced summary level fish and fish habitat data for waterbodies throughout the province of British Columbia and the Yukon Territory. Georeferenced information is digitized and linked to a 1:50,000 digital watershed atlas for use in Geographical Information Systems (GIS). FISS incorporates a number of new design concepts such as thematic segments, waterbody identifiers, and combines stream and lake information into one system.

A large part of the information contained in FISS was compiled from updated and edited SISS data, and various detailed and overview fisheries databases. Fisheries databases incorporated into FISS include the provincial Release Records database, Angling Guide Management System, and Steelhead Harvest Analysis. Federal data was obtained from the Salmon Escapement Database (SEDS), the Salmonid Enhancement Program Mark Recovery database, and the Water Survey of Canada monitoring program.

FISS was designed to assist with federal and provincial planning, project reviews, requests for information and research. The information contained in the FISS

database allows DFO and MELP to more effectively manage fish stocks and fish habitats. FISS information is also proving useful to private industry and public organizations.

This manual provides instructions for compiling new information that builds on the existing FISS database; it consists of five basic tasks:

- 1. Compile new fish and fish habitat information.
- 2. Map and georeference fish and fish habitat information.
- 3. Complete Stream Data Entry Form.
- 4. Complete Lake Data Entry Form.
- 5. Complete a bibliography.

Chapter 2. Compile New Fish and Fish Habitat Information

Compile New Fish and Fish Habitat Information

To compile new fish and fish habitat information:

• Collect historic data which are not already in the system. Record pertinent information onto FISS maps and Data Entry Forms.

Historic data may be obtained from the literature, consultant reports, government reports, surveys, or interviews with knowledgeable staff and/or First Nations representatives. To determine if historic data is already in the system:

- Obtain existing FISS maps from Archetype Print (see Appendix 1 for
- contact information).
- Obtain existing FISS bibliography from the DFO or MELP web sites (see Appendix 1 for contact information).
- Record information from all new contract work on FISS Data Entry Forms.

Information recorded on Data Entry Forms should be referenced. See "Complete a Bibliography" section of this manual for the proper methods of referencing information sources.

Chapter 3. Map and Georeference Fish and Fish Habitat Information

3.1 MAP AND GEOREFERENCE FISH AND FISH HABITAT INFORMATION

Fish and fish habitat information includes parameters such as fish distributions, critical spawning habitats, obstructions, and enhancement and management activities. This information needs to be mapped onto 1:50,000 NTS mapsheets and then georeferenced to detailed descriptions contained in Data Entry Forms.

3.2 MAP FISH AND FISH HABITAT INFORMATION

Map fish and fish habitat information onto 1:50,000 NTS mapsheets. Use a single point if the information is from a discrete location such as a fish hatchery. Use two points to define a zone of interest if the information pertains to a larger area such as a fish's distribution. Once these points or zones are drawn, the map is known as a FISS map. Appendix 2 gives an example of a FISS map.

To create a FISS map:

- Obtain the most recent 1:50,000 NTS mapsheet which includes the waterbody of interest. DO NOT FOLD MAPS.
- Draw the point or zone of interest at the appropriate location(s) on the NTS mapsheet.
- Write the appropriate FISS map symbol beside the point or zone of interest to indicate what fish or fish habitat information the point or zone represents.
 FISS map symbols are provided in Appendix 3. If there is no appropriate map symbol for a given point or zone of interest, write only the point identifier (see bullet below). If the FISS information pertains to the entire waterbody, record the Watershed Code and the appropriate FISS map symbol at the mouth of the stream, followed by a list of the fish species present.
- Write a unique point identifier (ID) beside the point or zone of interest to distinguish it from all other points or zones on the same mapsheet. Each ID consists of a four-digit number (e.g. 0001, 0234, 9999). All IDs MUST contain four digits. Give each point one point identifier. Give each zone of interest two point identifiers; the first for the upstream point and the second for the downstream point. If the downstream point of the zone is the mouth of the stream, there is no need to record the second point identifier.

3.3 GEOREFERENCE FISH AND FISH HABITAT INFORMATION

In addition to being mapped, fish and fish habitat information must be recorded on either a Stream Data Entry Form (Appendix 4) or a Lake Data Entry Form (Appendix 5). It is critically important that the points or zones mapped on the FISS map and the data contained in the Data Entry Forms are linked through georeferencing fields as outlined below.

- Record the 1:50,000 NTS mapsheet number on which the fish and fish habitat information was mapped in the "Map No." field of the Data Entry Form. This mapsheet code MUST contain six characters. Use a zero prefix where required and always follow the letter with a zero where the map sheets are numbered 1 through 9 (e.g. 092B01, 104G08, 082M16).
- Record the pertinent point identifier in the "ID" field of the Data Entry Form. This number MUST be four digits and MUST be identical to the ID recorded on the 1:50,000 NTS mapsheet.

A single point identifier may refer to one or more fish or fish habitat parameters. An example where this occurs is a fish migration barrier which affects several species. The barrier must first be recorded in the obstruction section of the form with each species affected listed in the "Species Blocked" field. In addition, this same point identifier must be used in the fish distribution section of the form for each affected species to define the distribution limits of each of those species.

Record the type of point in the "Type" field of the Data Entry Form. Most users of this manual will define the type of point as either "P" (point), "U" (upper zone limit; main channel), "S" (upper zone limit; secondary channel or side channel), "D" (lower zone limit), or "W" (whole waterbody). There are several rules for coding point types, depending on the location of the point and the area it is meant to encompass. Table 1 describes these special instances and Rules 1 through 8 elaborate on how to approach these situations (see "Additional Rules for Georeferencing by Point Type").

In addition to these five point types there are THREE POINT TYPES TO BE USED BY MELP OR DFO REGIONAL BIOLOGISTS ONLY: "F" (implied whole waterbody), "I" (implied upper zone limit) and "M" (mouth is downstream limit of implied distribution). If the mouth is not the downstream limit of the implied fish distribution, record "D" and use the highest known point for the upstream limits of the species from existing FISS data (i.e. either "U" or "P"). These additional point types allow regional biologists to elaborate on the information contained on the first production fish distribution maps without jeopardizing the integrity of the balance of the data. Whenever these implied codes are used the author(s) of the reference will be the regional biologist(s), reference type will be personal information/communication and publishing date will be the date the edits were performed (see "Complete a Bibliography" for details on referencing information). Each record on the Data Entry Form consists of two lines that allow either point or zone information to be recorded (Figure 1). Point information requires one line to be completed on the Data Entry Form whereas a zone requires two lines. If no points are given the fish and fish habitat information is attributed to the stream or lake as a whole and a "W" should be recorded for point "Type". For a zone, record the point Type as "U" or "S" (or "I" for MELP regional biologists ONLY) on the first line to indicate the upper limit of the zone. Record the point Type as "D" (or "M" for MELP regional biologists ONLY) on the second line to indicate the lower limit of the zone.

11. FISH DISTRIBUTION		
Map No. ID Type	Activity Comment	Ref No.
	S_P_L Spawn from Canada - United States border to mouth.	2 F B S R Y
0,9,2,H,0,30,1,2,1D		1.01101
M	D B L Steelhead Trout stocks have declined drastically due	29E-21
	to over-harvest and inadequate escapement.	
M	S P L Spawn throughout mainstem and side channels	EW125
	starting at Vedder Crossing.	EW128

Figure 1. Example of a completed "Fish Distribution" section of a Stream Data Entry Form.

A new 10-character field called MAPNID consists of the the six-character "Map No." followed by the four-number "ID" (e.g. 092F010001, 082M160123, 104G089999). MAPNID is also known as the unique identifier because each point representing a single parameter in this new MAPNID field will be uniquely identified throughout the province. The MAPNID field will be used as the primary key for linking the FISS attribute data contained on Data Entry Forms to the Watershed Atlas.

3.4 ADDITIONAL RULES FOR GEOREFERENCING BY POINT TYPE

Table 1. Special situations affecting the recording of point "Type" and therules used to address these situations.

Point(s) represent:	Rules
Data tied to the water body as a whole (i.e. point type "W").	See rule 1
A point site location (i.e. point type "P").	See rules 2 and 3
A zone of interest covering that portion of a main channel bounded by the upstream point "U" and the mouth of the main channel.	See rule 4
A zone of interest covering that portion of a main channel bounded by the upstream point "U" and the downstream point "D".	See rules 5 and 6
A zone of interest covering that portion of a secondary channel bounded by the upstream point "S" and the mouth or outlet of the secondary channel (i.e. the point where a side channel re-enters a parent stream).	See rule 7
A zone of interest covering that portion of a secondary channel bounded by the upstream point "S" and the downstream point "D".	See rule 8

- **Rule 1:** Use point type "W" if data about a specific location or zone of interest is not appropriate or unknown. Leave the "Map No." and "ID" fields blank on the Data Entry Form. The information will be georeferenced by default via the watershed code to either the stream mouth representing the entire stream or the lake outlet representing the entire lake.
- **Rule 2:** If you are recording information for an entire lake do NOT code individual points, use point type "W" (see Rule 1). Spatial

information related to lakes, such as a shore spawning point, must be recorded on the Lake Data Entry Form.

Rule 3: If you are referring to a specific location do NOT code points at stream mouths. If a point is at the mouth of a tributary stream, place the point on the tributary, NOT the parent stream (see Figure 2).

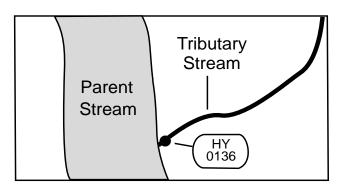


Figure 2. Proper location of points near tributary stream mouths.

Rule 4: If the downstream boundary of the zone of interest is the stream mouth do NOT code a downstream point (i.e. "D") on the stream or the form. The GIS software will display the zone of interest as extending from the upstream point to the mouth.

When a stream enters a lake as part of the mainstem flow through the lake, code a downstream point at the lake inlet confluence ONLY if the zone of interest is to terminate at the lake inlet. If a downstream point is not coded at the lake inlet confluence then the zone will continue downstream through the lake to either the mainstem stream mouth or a downstream point as otherwise placed.

- **Rule 5:** Zones are only applicable to a single waterbody such as a stream. If a zone of interest covers two streams, such as a main channel plus a tributary, two zones must be properly coded; one for the main channel portion and one for the tributary portion.
- **Rule 6:** Where a zone of interest includes lakes, code upstream points in lake tributary streams where necessary but do NOT code a downstream point "D" at the mouth of tributaries (reasons are given in Rule 4).

Where a zone of interest begins just downstream of a lake, code a "U" point at the lake outlet, and a "D" point at the lower limit of the

zone (unless the downstream limit is the stream mouth or another lake).

- **Rule 7:** If the downstream boundary of the zone of interest occurs at the mouth or outlet of the secondary channel do NOT code a downstream point (i.e. "D") on the secondary channel. In the case of side channels or distributaries, the software will display the distribution zone extending downstream to the outlet.
- **Rule 8:** If the downstream boundary of a zone of interest occurs upstream of the mouth of the secondary channel, place a numbered point on the map at that location and record that point number on the Stream Data Entry Form.

3.5 TRANSFER INFO BETWEEN 1:50,000 AND 1:20,000 MAPS

For selected urban areas all existing and new information collected on 1:20,000 Terrain Resource Information Management (TRIM) maps, or other large scale maps such as 1:5,000 or 1:10,000, must be copied onto 1:50,000 FISS maps. THE 1:50,000 UNIQUE IDENTIFIERS AND MAP SYMBOL PROTOCOLS MUST BE USED WHEN TRANSCRIBING INFORMATION FROM THE LARGER SCALE MAPS.

IT IS ESSENTIAL THAT BOTH THE MAP NUMBER AND POINT IDENTIFIER BE GENERATED FROM THE 1:50,000 MAP BASE. It may be necessary to summarize 1:20,000 information prior to transcribing it to the 1:50,000 map base. For example, when information has been collected for a small stream that exists on TRIM but not on a 1:50,000 map, the information must be summarized as only one point. This point must be placed at the confluence of the small stream with an existing stream on the 1:50,000 map. The point would need a unique identifier which would be generated from the 1:50,000 base. It is not necessary to capture the line work of the stream or ditch, only the point of confluence with any stream on a 1:50,000 map base.

Entries should be qualified by comments in the "Comment" field.

Chapter 4. Complete Stream Data Entry Form

4.1 COMPLETE STREAM DATA ENTRY FORM

Once information has been compiled and mapped, a Stream Data Entry Form must be completed, one form for each stream. A blank Stream Data Entry Form is provided in Appendix 4. Photocopy this form and record information on the copy, or obtain a clean blank form for photocopying from MELP or print forms from the DFO web site (see Appendix 1 for contact information).

STREAM DATA ENTRY FORMS MUST BE COMPLETED FOR ALL WORK PERTAINING TO FISH AND FISH HABITATS.

The Stream Data Entry Form consists of 14 sections. Sections 4.2 through 4.10 pertain to the stream and include referencing information, stream information, provincial fisheries management objectives, enhancement and management activities, resource use information, fisheries potential and constraints, obstructions, land use and value/sensitivity. Sections 4.11 through 4.15 pertain to individual species or stocks of fish and include species/stock identification, fish distribution, harvest and use, escapement and life history and timing. Sections 4.11 through 4.15 must be completed for each species or stock present in any given stream. Detailed descriptions on how to complete each section are provided in the following pages.

Numerous FISS codes are required to properly complete the Stream Data Entry Form. Codes are introduced and explained in the pages that follow. For easy reference, all FISS codes are listed in alphabetical order in Appendix 6.

4.2 REFERENCING INFORMATION

Referencing Information provides basic data about the stream as a whole. Descriptions of the data which should be included in section 4.2 fields are given below. An example of a completed Referencing Information section is given in Figure 3. Please note that Figure 3 is for example purposes only. Not all fields will be completed on any given form. For example, only the 37-digit watershed code OR the 45-digit watershed code OR the SISS/RAB code need be filled-in. The 37-digit watershed code is preferred. The SISS/RAB code should only be used if the 37-digit watershed code can not be determined. If one of these codes is completed the last two lines concerning confluence and ILPs will be left blank. Conversely, if the watershed or SISS/RAB codes do not exist, either the confluence information OR the ILP information must be completed.

1. REFERENCING INFORMATION
Stream Name Alias #1
Chilliwack River Vedder River
Completed by Date (yy/mm/dd) Alias #2
W, i, I, I, o, w, s, P
Watershed Code (37 digits) New Watershed Code (45 digits)
1,0,0,-,0,6,5,7,-,0,9,7,-,0,0,0 1,0,0,-,0,6,5,7,0,0,-,0,9,7,0,0,-,0,0,0,0, <u>-</u>
Vatershed Code (cont.) New Vatershed Code (cont.)
-,0,0,0,-,0,0,0,-,0,0,0,0,0,0,0,0,0,0,0
Watershed Code (cont.) New Watershed Code (cont.)
-,0,0,0,-,0,0,0,-,0,0,0,0,0,0,0,0,0,0,0
SISS/RAB Code (21 digits)
0,0,-,0,6,0,0,-,0,2,0,-,0,0,0,-,0,0,0,-,0,0,0,-,0,0,0
1:50,000 Map No. ID 1:50,000 Zone Easting Northing
Confluence IC 0 9 2 F 0 3 0 1 0 6 P C O N Confluence U 1 0 3 1 7 6 0 0 5 4 5 2 9 0 0
1:20,000 Map No. Project ID ILP No. NAD 1:20,C Zone Easting Northing
^{LPID} 0 8 2 K 0 0 3 N A Z W R 0 0 0 1 8 3 P I L P LPUT 1 0 4 4 0 2 9 8 5 9 1 3 6 5 4

Figure 3. Example of a completed section 4.2. Referencing Information

- **Stream Name:** Gazetted name of the stream as listed in the Gazetteer of Canada or as printed on 1:50,000 NTS map.
- Alias 1: The most common local name or alias of the stream.
- Alias 2: Alternate local name or alias of the stream.
- **Completed By:** Last name, then a space, plus first initial of person compiling and/or updating the data forms and map.
- Date: Date of completion of form or update of form. Record as yy/mm/dd.
- Watershed Code: The 37-digit Hierarchical Watershed Code (HWC) from the 1:50,000 Watershed Atlas. MUST RECORD A WATERSHED CODE FOR ALL FISS INFORMATION. This code is presently the standard. This code may be obtained from several sources (Appendix 1).

New Watershed

Code: A 45-digit code which is an extended version of the HWC. MUST RECORD A WATERSHED CODE FOR ALL FISS INFORMATION. This code will be the standard in the future; the 37-digit watershed code is presently the standard. The 45-digit watershed code may be obtained from several sources (Appendix 1). **SISS/RAB Code:** A 21-digit watershed code currently recorded in the SISS catalogues. This code may be obtained from several sources (Appendix 1).

1:50,000 Confluence II

Confluence ID: FOR STREAMS THAT DO NOT HAVE A WATERSHED CODE (i.e. streams which are not on 1:50,000 maps or are not listed in the Watershed Atlas), the "Confluence ID" represents a unique spatial identifier located at the unidentified stream's confluence with the parent stream. If there is no confluence (e.g. the stream goes underground immediately before entering the parent stream), locate the point on the stream nearest the parent stream. The "Confluence ID" consists of the georeference information fields "Map No." and "ID". See the "Map and Georeference Fish and Fish Habitat Information" section of the manual for instructions on how to complete these fields. The "Confluence ID" field also consists of a box which always contains "P" for point type and "CON" for confluence.

In addition to coding the confluence ID point, enter the Watershed Code for the parent stream, with "AA1" as the next level of digits. Additional uncoded streams on the same parent stream are given sequential numbers (AA1, AA2, AA3, etc.).

- **Confluence UTM:** "Zone", "Easting" and "Northing" values of the stream confluence or nearest point. Only record confluence UTM for streams with no watershed code.
- **1:20,000 ILP ID:** The Interim Locational Identifier (ILP) is a temporary code applied to an unidentified waterbody on 1:20,000 maps. For each ILP, record the "Map No." on which the ILP was drawn, a unique "Project ID" and "ILP No." and the appropriate map datum (i.e. "NAD"). Details on how to use and record ILPs are given in Appendix 7. The ILP ID also consists of a box which always contains "P" for point type and "ILP" for Interim Locational Identifier.
- **1:20,000 ILP UTM:** For each ILP record the "Zone", "Easting" and "Northing" values. Only record ILP UTM for streams with no watershed code, and if the data is not being referenced on a map.

4.3. STREAM INFORMATION

Stream Information provides basic data about individual streams, but does not include information about its tributaries. A separate Data Entry Form must therefore be completed for every stream or creek, regardless of how small it may be. Descriptions of the data which should be included in section 4.3 fields are given below. An example of a completed Stream Information section is given in Figure 4.

	N / 1			4 A T																									
WATER SURVEY OF CANADA STATIONS Map No. ID Station No. Ref No.																													
	Map	<u>NO.</u>	-		0		ID	-	0	-					Stat				_		-		Ref		_			-	_
Loc. Ref	0	9	2	н	0	4	0	, ² ,	8	3	Р	W	S	С	U	8	м	н	U	0	1		w	S	ຸດຸ	0	U	1	
	0	9	2	Н	0	3	0	1	2	9	Р	W	s	С	0	8	Μ	Н	0	1	6		W	S	С	0	0	1	
	0	9	2	G	0	1	0	9	3	5	Ρ	W	S	С	0	8	Μ	н	0	4	7	ı	W	S	С	0	0	1	٦
	0	9	2	Н	0	4	0	2	8	4	Ρ	W	S	С	0	8	М	н	0	5	5		W	S	С	0	0	1	٦
WATER QUAI		STA	ΓΙΟΝ	s																									_
	Мар	No.					ID								Stat	ion N	o.						Ref	No.					
Loc. Ref	0	9	2	Н	0	4	0	2	8	3	Ρ	W	Q	S	0	8	Μ	Н	0	0	1		W	S	С	0	0	2	
	0	9	2	ĸ	1	2	2	0	1	1	Ρ	W	Q	S	E	2	2	2	9	8	8		Н	Q	0	2	9	0	
											Ρ	W	Q	S															

Figure 4. Example of a completed section 4.3. Stream Information.

WATER SURVEY OF CANADA STATIONS

Georeference

- Information: Consists of three fields: "Map No.", "ID", and "Type". These fields are described in detail in the "Georeference Fish and Fish Habitat Information" section of this manual. Point "Type" is always "P" and has already been coded on the Data Entry Form in the shaded box. This box also contains the code "WSC" signifying Water Survey of Canada.
- **Station No.:** Record the WSC station number.
- **Ref No.:** Record bibliographic reference number(s) for any references pertaining to WSC station information.

Note: Actual WSC data will be accessed as digital data.

WATER QUALITY STATIONS

Contains information for all permanent sites used to access water quality, including SEAM (System for Environmental Assessment and Management) and EMS (Environmental Monitoring System) sites.

Georeference

- Information: Consists of three fields: "Map No.", "ID", and "Type". These fields are described in detail in the "Georeference Fish and Fish Habitat Information" section of this manual. Point "Type" is always "P" and has already been coded on the Data Entry Form in a separate box. This box also contains the code "WQS" signifying Water Quality Station.
- **Station No.:** Record the water quality station number for *permanent* stations. For *non-permanent* water quality stations only record a reference number.
- **Ref No.:** Record bibliographic reference number(s) for water quality information, including information pertaining to non-permanent water quality stations. Also include references that pertain to water quality objectives.

Note: This data may be available in electronic format through water management agency offices.

4.4. PROVINCIAL FISHERIES MANAGEMENT OBJECTIVES

Provincial Fisheries Management Objectives provides information about the overall fisheries management objectives of MELP for the stream as a whole. It does not provide information about the management objectives for individual fish species. Descriptions of the data which should be included in section 4.4 fields are given below. An example of a completed Provincial Fisheries Management Objectives section is given in Figure 5.

3. PROVINCIAL FISHERIES MANAGEMENT OBJECTIVES								
Habitat Type	Management Objective 1	AH	Management Objective 2	Α,				

Figure 5. Example of a completed section 4.4. Provincial Fisheries Management Objectives.

Habitat Type:	Record the habitat type as either an anadromous river or an
	inland river. An anadromous river contains anadromous fish.
	An inland river contains no anadromous fish.

Anadromous River	=	AR
Inland River	=	IR

Management

Objective 1: Record the first level of management objectives as they relate to the status of sport fisheries or various efforts to preserve fish. No standardized accepted system exists at this time. A system applicable to small lakes management objectives has been proposed as follows:

Angler Use	=	Α
Angler Use Low	=	AL
Angler Use Medium	=	AM
Angler Use High	=	AH
Preservation	=	Р
Preservation / Broodstock	=	PB
Preservation / Genetic Refugia	=	PG
Preservation / Research	=	PR

This system should be used if possible. Other regional systems may exist that have yet to be translated into this system. In this case enter a code of up to two letters, which has meaning for the system currently in use (e.g. Quality = L, Quantity = Q, Trophy = T, Wilderness = W).

Management Objective 2:

Record the second level of management objectives as it relates to the origin of fish in the river. Use one of the following codes:

Augmented *	=	Α
Hatchery **	=	Н
Wild	=	W
Wild Indigenous	=	WI
Wild Naturalized	=	WN

* Stocked with hatchery fish, but not dependent on hatchery for total production.

** Fishery is totally dependent on hatchery production.

4.5. ENHANCEMENT AND MANAGEMENT ACTIVITIES

Enhancement and management Activities provides information about the actions taken to enhance and manage fish habitats. Descriptions of the data which should be included in section 4.5 fields are given below. An example of a completed Enhancement and Management Activities section is given in Figure 6.

٩ə	рľ	No	».					<u> </u>		1	ΥP.	e .	Act	ivit	У		rol	ect					Sta	rt		"INIS	h S	pecie	<i>o</i> ,	<u></u>		~	_	_			Re	f No.			
1		1	1							1	N	N	4	s,	्य		N, I	E , I	L, I	Ρ,	1		9	3	to g	9 4	ŀ	1 1		्य	1		1	1			2	9	R,-	1,	5
1			1	-				Ľ.	í.	1			Con	nm•	ent	Min	isti	ry (of I	En	vire	no	пе	nt (ME	LP)	bi	ophy	/sic	cal	su	ve	у.				2	9	E	2	3
1	9	i	2	H	0	3	0	1	2		9	PI	E,I	H,	S,	P	i.	្ប	ï	8	1		7	5	to- i	7 8	1	5 T		C,	Τ,	1	<u>۱</u>	1			2	9	E	9	7
1		1	1					а С	80) [3]	1		1	Con	nm	ent	Gra	ive	el pl	lac	en	ner	nt; (Ch	illiv	/ac	k La	ake	e out	tlet;	Ce	entr	e C	re	ek	side cl	hanne	9I.		102	11	
			-					n.	12		N	N	A,	S	М,					_			7	6	to-	7 9		; 0		с. П							2	9	E,-	.7.	

Figure 6. Example of a completed section 4.5. Enhancement and Management Activities.

Georeference

•••••	
Information:	Consists of three components: "Map No.", "ID", and "Type".
	These items are described in detail in the "Georeference
	Fish and Fish Habitat Information" section of this manual.

- Activity: Up to a four character code indicating habitat enhancement or management activity. Codes are listed in Appendix 8.
- **Project:** Up to a six-character code which references external data sources. Examples of external data sources include the HCF database or the SEP database. These letter codes are combined with number codes to distinguish each project (e.g. HCF237).
- Start to Finish: Years in which the project was or is active. If the project is still active leave the "Finish" field blank. Record the last two digits of the year.
- **Species:** Record the species codes for target species for enhancement/management activities if applicable. B.C. fish species and their codes are listed by taxonomic groupings in Appendix 9A, alphabetical order by common names in Appendix 9B and alphabetical order by codes in Appendix 9C.

Ref No.: Record bibliographic reference number(s).

Note: many of these activities will be linked to external databases. These external dataset linkages will provide additional summary information as needed. Examples of datasets that will be directly linked include:

- stocking records from the provincial release records database (RRDB)
- angling regulations synopsis (in future)
- **Comment:** Record any pertinent information which is not accounted for in other fields.

4.6. RESOURCE USE INFORMATION

Resource Use Information provides information about the type of activities occurring on the stream as a whole. Individual species records should be entered in section 4.13. Harvest and Use. Descriptions of the data which should be included in section 4.6 fields are given below. An example of a completed Resource Use Information section is given in Figure 7.

-	No).			ID		Т	pe	Ac	tivi	ty	Ca	tch	Me	an	_	Hi	gh			Low	<u> </u>			Eff	ort	Mea	n	н	ligh			L	ow		
	ī	4	1	ř.	i.	ĩ	í	w					8	í.	5	9		-	7	2	1	1	4	5	4	1	î	,8	3	1.1	_	1		ĩ	ï	1
Ĺ	Т	<u> </u>	Т	123		12	L	335		aso I	". 		8	6	Ľ	1	9	Co													No.	; t	J N	1 <u>5</u>		1
_				3				w	n	E	~				4	3			 2	0	í.,			6	25. 			3	2		1	1	T			
Í.	ĩ	2	T	1	- T	13	1			- E 350		Ц	-	Ļ	<u> </u>	<u>ب</u>	<u> </u>	c	_	- 1	1	- I	1				- 1	1	1	1_1	No.	1	1	1	1	1

Figure 7. Example of a completed section 4.6. Resource Use Information.

Georeference

Information: Co

Consists of three components: "Map No.", "ID", and "Type". These items are described in detail in the "Georeference Fish and Fish Habitat Information" section of this manual. Activity: A code of up to three characters indicating the type of resource use. Record the most appropriate code from the list below.

Guides	=	AGU
Commercial	=	COM
Domestic	=	DOM
Fishing Lodge	=	FLG
Native	=	NAT
Recreational	=	REC
Viewing	=	VUE

- Catch: Record mean, high and low catch figures based on annual catch data. Where data is available in the Steelhead Harvest Analysis, SLIM or other external dataset, do not record information on this form. These data will be accessed electronically.
- Effort: Record mean, high and low effort figures based on annual effort data. Where data is available in the Steelhead Harvest Analysis, SLIM or other external dataset, do not record information on this form. These data will be accessed electronically.
- Season: Season of use; largely for angling. Record one to four of the codes listed below.

Winter	=	Α
Spring	=	В
Summer	=	С
Fall	=	D

- **Start To Finish:** Years in which the project was or is active. If the project is still active leave the "Finish" field blank. Record the last two digits of the year.
- **Comment:** Record any pertinent information which is not accounted for in other fields.

Ref No. Record bibliographic reference number(s).

4.7. FISH PRODUCTION POTENTIAL AND CONSTRAINTS

Fish Production Potential and Constraints provides information about activities which affect fisheries production. Land uses may only be referred to in this section if they have been documented as constraints. Otherwise, they should be recorded in section 4.9. Land Use. Descriptions of the data which should be included in section 4.7 fields are given below. An example of a completed Fish Production Potential and Constraints section is given in Figure 8.

Мар	No				ID		т	ype	A-	ctivity	P	L	Speci	ies	Comment	Ref	No.		
-	1		1			-	-	W	E	HS	Р	H	1	1	Considered most productive system in Fraser Delta planning unit for all species except Cutthroat. Top producer of Steelhead.	2	9 E	- 2 - 2	2 1
19	1 2	2 H	10	3	0	1	2 9	Р	E	<u>, o</u>	P	L	-1	1	Removal of logging debris from outlet of Chilliwack Lake suggested.	-	W 1	3 1	3
) 9	12	! H	1 0	3	0	1 ;	2 2	U	B	1 1 1	С	H	ст	1	Declining Chum/Pink Salmon pop. spawning in creek have possibly led to drastically declining Cutthroat stocks (i.e. declining prey pop.).	2	FB	S F	₹ Y

Figure 8. Example of a completed section 4.7. Fish Production Potential and Constraints.

Georeference

- Information: Consists of three components: "Map No.", "ID", and "Type". These items are described in detail in the "Georeference Fish and Fish Habitat Information" section of this manual.
- Activity: Activities with the potential to increase fish production are represented by codes of up to four letters. They consist of the Enhancement and Management Activities Codes listed in Appendix 8. Record the most appropriate code.

General information and activities causing constraints on fish production are represented by codes of up to four letters. These codes are listed in Appendix 10. Record the most appropriate code.

P: Record one of the single-letter codes below to indicate the nature of the activity.

Potential for increasing fisheries production = P Constraint on fisheries production = C General information that

has not been identified as

	either a potential or constraint to fisheries production	=	G	
L:	This is the value judgment one of the following option	•	ential o	or constraint. Record
	Low Potential/Constraint Average Potential/Constra High Potential/Constraint	lint	= = =	L M H
Species:	Record the code of the spe experience increased proc influenced by the constrain codes are listed by taxono alphabetical order by come alphabetical order by code	luction nt. B.C mic gro mon na	, or the 5. fish s oupings ames ir	species which is pecies and their s in Appendix 9A, n Appendix 9B and
Comment:	For all entries, record addi data contained in other fie		nforma	tion which qualifies
Ref No.:	Record bibliographic reference	ence n	umber((s).

4.8. OBSTRUCTIONS

Obstructions provides information about obstructions in the stream which affect fish, and lists the fish species which are affected. Do not enter information about an obstruction which has been removed either through natural causes or stream enhancement efforts. Descriptions of the data which should be included in section 4.8 fields are given below. An example of a completed Obstructions section is given in Figure 9.

Map No.	8		ID			Тур)e	Obs.	Height	i	Length		Species	Blocked	 					2	157		
9 2	G 0	1	0	1,	1,	2	Р	R,		0	1.1	0	A O		- 1 - 1 - i	1.	- 100	1	a Ì	- I.S.		1.1	2
11	ат	123		- 1	1			Comm	ient						 				Re	^{f N•} 2	9	D*	5
9 2	_G_0	1	0	1	1,	3	P	C,		0	1.1	0	A,F		1 1	Ī.	 (3) 	12	a å				
								Comm	ent										Rei	f N-2	9	n – 4	5

Figure 9. Example of a completed section 4.8. Obstructions.

Georeference Information: Consists of three components: "Map No.", "ID", and "Type". These items are described in detail in the "Georeference Fish and Fish Habitat Information" section of this manual. Obstruction: Types of obstructions which affect fish movements. Record the appropriate one or two-letter code from the list below. Beaver Dam BD = Cascade = С = Canvon CN Culvert CV = Dam = D F Falls = Hvdro Dam HD = = PD Persistent Debris * PU Pump = Rock = R Х Log Jam = VB Velocity Barrier = * Debris present for several years. Height: Height of the obstruction in metres. Length: Length of the obstruction in metres.

- **Species Blocked:** Record the code of the species which have been blocked by the obstruction. B.C. fish species and their codes are listed by taxonomic groupings in Appendix 9A, alphabetical order by common names in Appendix 9B and alphabetical order by codes in Appendix 9C.
- **Comment:** Record any additional information which will help define the obstruction more clearly.
- **Ref No.:** Record bibliographic reference number(s).

4.9. LAND USE

Land Use provides information about the types of land uses occurring in the vicinity of the stream. Descriptions of the data which should be included in

section 4.9 fields are given below. An example of a completed Land Use section is given in Figure 10.

ï	No	5	Υ.	10	Γ.	2	~	<u>,</u>	W								Extensive logging in upper watershed.	29E	- 1 5
		1	1	3															
î	ĩ	4	Ξř	r.		2	e.	ĩ	w	L	D	м 19	1	ា	ĩ	Î	B.C. Tel lightguide crossing.	29E	-76
L	1	а.	4	18	L			L											
î	7	5	Υ.	10	5	,	~	ĩ	w	B	R	х. - Х		<u>_</u> 1	- î	Ĩ	End of logging road (cross river by log bridge).	2 F B	SRY

Figure 10. Example of a completed section 4.9. Land Use.

Georeference

Information: Consists of three components: "Map No.", "ID", and "Type". These items are described in detail in the "Georeference Fish and Fish Habitat Information" section of this manual.

Land Use: Types of land uses in the vicinity of the stream. Record the appropriate two-letter code from the list below.

Land Use *	=	LU
Agriculture	=	AG
Bridge	=	BR
Forestry	=	FO
Industrial Processing	=	IP
Linear Development	=	LD
Mining	=	MI
Pipeline Crossing	=	ΡL
Placer Mining	=	ΡM
Parks	=	PR
Powerline Crossing	=	PΧ
Road	=	RD
Reserves	=	RE
Urban Development	=	UD
•		

* General/unspecified land use.

Date: The date the land use was observed. Record as yy/mm/dd.

- **Comment:** Record a brief description of the type of land use.
- **Ref No.:** Record bibliographic reference number(s).

4.10. VALUE AND SENSITIVITY

Value and Sensitivity provides information about the type of value placed on the stream and the sensitivity of the fish habitats/stocks of that stream. This information helps to flag significant attributes of waterbodies such as potential for angling, recreation and aesthetic considerations. Descriptions of the data which should be included in section 4.10 fields are given below. An example of a completed Value and Sensitivity section is given in Figure 11.

Map	No	».			ID		T	ype	Coo	e	Value Comment	Ref No.
1	1	1	1	1	1	ĩ	1	w	R	E , C	Most important waterway in province for river based	2 F B S R Y
1	1	4	ĩ	12		- Normal States and St	1		rec	reat	tion; angling, rafting, kayaking, and canoeing.	
Map	No	o.			ID		T	уре	Coo	e	Sensitivity Comment	Ref No.
1	1	4	ĩ	ř.	1	ĕ	1	w	F,	I,S	Wild Steelhead Trout stocks decreased due to over harvest;	2 F B S R Y
	1								rea	ulat	ions and hatchery stocking imposed to combat the problem.	

Figure 11. Example of a completed section 4.10. Value and Sensitivity.

Georeference Information:	Consists of three compon These items are describe Fish and Fish Habitat Info	d in de	
Value Codes:	The type of value attribute appropriate code from the		
	Angling Sites Viewing Sites High Aesthetic Values Recreational Values	= = =	ANG VUE SEE REC
		l area p her info	erated by field staff to meet blanning. They are meant to prmation presented in the
Value Comment:	Emphasize values where by the data.	they ar	re not adequately covered

Ref No.: Record bibl	iographic reference number(s).
----------------------	--------------------------------

Sensitivity Codes: The main component of a stream which is sensitive and most vulnerable to negative impacts. Record the appropriate code from the list below.

Sensitive Fish Stock = FIS Sensitive Habitat = HAB

Note: These codes can be generated by field staff to meet the specific needs of local area planning. They are meant to be quite generic, with further information presented in the "Comment" field as required.

Sensitivity	
Comment:	Emphasize sensitivities where they are not adequately covered by the data.

Ref No.: Record bibliographic reference number(s).

4.11. SPECIES AND STOCK IDENTIFICATION

Species and Stock Identification begins the information records related to individual species and stocks. As multiple species and stocks likely occur in each stream, many records will need to be completed. As a result, additional pages of sections 4.11 through 4.15 may be required. Descriptions of the data which should be included in section 4.11 fields are given below. An example of a completed Species and Stock Identification section is given in Figure 12.

10. SP	ECIES AND STOCK	IDENTIFICATION				
Species	Char Stock	Stock Type	Mgt Cla	CDC Local	CDC Global	
ST	AN	Winter	A .			

Figure 12. Example of a completed section 4.11. Species and Stock Identification.

Species: Record the codes of ALL fish species found in the stream. B.C. fish species and their codes are listed by taxonomic groupings in Appendix 9A, alphabetical order by common names in Appendix 9B and alphabetical order by codes in Appendix 9C.

Stock Characteristics:	The characteristic residence and movement patterns of the fish stock. Record the appropriate code from the list below.
	Adfluvial *=ADAnadromous **=ANFluvial ***=FLResident ****=RSNot Specified *****=NS
	 Spends part of life in lake and part in river. Spawn in river, migrate to ocean. Resident in river for entire life. Resident in lake for entire life. Unknown.
Stock:	Distinguishes between fish of the same species which occupy more than one waterbody (e.g. <i>Nanoose</i> cutthroat). Record up to nine characters. Only complete this field if the stock is known.
Stock Type:	Distinguishes between fish of the same stock based on the timing of migrations (e.g. <i>odd/even</i> pinks, <i>summer/winter</i> steelhead, <i>early/late</i> chinook). Record up to nine characters.
Stock Manageme Classification:	nt Identifies the nature of the stock and the degree of human intervention. Record the appropriate code from the list below.
	Augmented *=AHatchery **=HWild Indigenous=WIWild Naturalized=WN
	 * Stocked with hatchery fish, but not dependent on hatchery for total production. ** Fishery is totally dependent on hatchery production.
Stock Status:	Record stock status using the Conservation Data Centre's (CDC) global and local rankings. The CDC fields will not be required for many lake or stream systems. General CDC rankings are given below.
	CDC Local - S1, S2, S3, S4, S5

CDC Global - G1, G2, G3, G4, G5

In addition to these rankings there are a number of variations and combinations.

Rankings are available on CDC tracking lists. Stock information is also available from the American Fisheries Society's Stock Status report (Nehlsen et al.). Known locations of rare fish are presented in the rare fish of B.C. draft.

4.12. FISH DISTRIBUTION

Fish Distribution indicates the presence of a fish species and describes the major activity of those fish. Complete one section 4.12 for each section 4.11 completed above. Descriptions of the data which should be included in section 4.12 fields are given below. An example of a completed Fish Distribution section is given in Figure 13.

M	lap	No.				ID.			т	/pe	A	ctivi	ty	Comment	Ref No.
0	9	2	Ч	0	3	0	1	2	4	U	S	P	L	Spawn from Canada - United States border to mouth.	2 F B S R Y
0	9	1 2	Н	0	3	0	1	2	1	D			l.		
k	ĩ	i.	<u>i</u> :			3			ï	W	0	B	L	Steelhead Trout stocks have declined drastically due	29E-21
Ĩ	1	1	1		103 103	_						···		to over-harvest and inadequate escapement.	
6	ï	1	<u>.</u>			- 1			ï	w	S	P	L	Spawn throughout mainstem and side channels	EW125
	1		į.		10				Ì			8	220	starting at Vedder Crossing.	EW128
	1	1	1		100	1			1			1	1		

Figure 13. Example of a completed section 4.12. Fish Distribution.

Georeference Information:	Consists of three components: "Map No.", "ID", and "Type". These items are described in detail in the "Georeference Fish and Fish Habitat Information" section of this manual.
Activity:	Describes the presence of fish and the major activity of those fish. Record the most appropriate code from the list below.

Holding or Staging Location	=	HOL
No Fish Caught	=	NFC
No Fish Observed (YUKON ONLY)	=	NFO
No Fish Present *	=	NFP
Fish Observed at this Point or Zone	=	OBL
Rearing Location	=	REA
Spawning in Estuary	=	SPE
Spawning Location **	=	SPL
Major Spawning Location	=	SPM
Unconfirmed Siting (YUKON ONLY)	=	UNC
 Record NFP for areas that have been to Forest Practices Code methods and of fish. Do not confuse no fish presence caught (NFC). 	nd four	nd to be barren

- ** In YUKON, all Salmon observed can be assumed to be spawning anywhere up to that point.
- **Comment:** Add details of distribution such as unique spawning location or heavy spawning.

Ref No.: Record bibliographic reference number(s).

4.13. HARVEST AND USE

Harvest and Use indicates the harvest and use of individual species and stocks of fish. This is in contrast to section 4.6. Resource Use Information which relates to information about the whole stream. Much of this information will be obtained through electronic links with existing databases such as the Steelhead Harvest Analysis and SLIM. In this situation, do not record information on the Stream Data Entry Form. For non-linked information sources complete one section 4.13 for each section 4.13 fields are given below. An example of a completed Harvest and Use section is given in Figure 14.

Map No.	_			Туре	Ac	tivity	Catch Mean	High	Effort Mean	High	CPU Mean	High
	i i	1	ĩ	w	R	E C	6		, , ,2,8			Lerri
	e ins	1	1000		Se	ason I	Start to Fin	nish Comment	keenia direnda dir	teret de keen	2.0	tef No. 5 U M - 3

Figure 14. Example of a completed section 4.13. Harvest and Use.

Georeference

- Information: Consists of three components: "Map No.", "ID", and "Type". These items are described in detail in the "Georeference Fish and Fish Habitat Information" section of this manual.
- Activity: Describes the type of use for individual species and stocks. Record the appropriate code from the list below.

Guides	=	AGU
Commercial	=	COM
Domestic	=	DOM
Fishing Lodge	=	FLG
Native	=	NAT
Recreational	=	REC
Viewing	=	VUE

- Catch: Mean and high annual catch figures from reports. Where data is available in the Steelhead Harvest Analysis, SLIM or other external dataset, do not record information on this form.
- Effort: Mean and high annual effort figures from reports. Where data is available in the Steelhead Harvest Analysis, SLIM or other external dataset, do not record information on this form.
- CPUE: Mean and high catch per unit effort (CPUE) figures from reports. Where data is available in the Steelhead Harvest Analysis, SLIM or other external dataset, do not record information on this form.
- Season: Season of use; largely for angling. Record one to four of the codes listed below.

Winter	=	Α
Spring	=	В
Summer	=	С
Fall	=	D

- Start to Finish: Years in which the project was or is active. If the project is still active leave the "Finish" field blank. Record the last two digits of the year.
- **Comment:** Record any pertinent information which is not accounted for in other fields.
- **Ref No.:** Record bibliographic reference number(s).

4.14 ESCAPEMENT

Escapement data need be recorded for non-salmon species only because salmon escapements are available from the SEDS database. Descriptions of the data which should be included in section 4.14 fields are given below. An example of a completed Escapement and Population Numbers section is given in Figure 15.

13. ESG	CA	PE	ME	IN	Т																																								
Species	10	Y	r. Po	rio	d	 10	۲r.	Μ	lean				10	Yr.	Ma	x.			P	eric	o b c	of F	Rec	ord	Ε.,				١v	lax.					Y	ar			_	Tar	get	2			
CO	8	2	-	9	1	1		0.0	8	1	3	8	1		4,	5	0	0	1	9	1.5	5	3	_	1	9	9	1		4,	5	1	о ₁	0	1	9	8 	7 ef P	4		F	0	F	-	
8						 																																	t	-	<u></u>	Ŭ			

Figure 15. Example of a completed section 4.14. Escapement.

Species:	Record the code of the fish species being described. B.C. fish species and their codes are listed by taxonomic groupings in Appendix 9A, alphabetical order by common names in Appendix 9B and alphabetical order by codes in Appendix 9C.
10 Yr Period:	10-year period for which the mean and maximum values are provided (SEDS will refer to the last 10-year period). Record the last two numbers of the initial year and the last two numbers of the year 10 years later.
10 Yr Mean:	Mean escapement over the 10-year period recorded above (SEDS will refer to the last 10-year period).
10 Yr Maximum:	Maximum recorded escapement within the 10-year period recorded above (SEDS will refer to the last 10-year period).
Period of Record:	The complete range of years for which data is available. Record all four numbers for the initial year and the final year.
Historic Maximum	Maximum recorded escapement over the complete period of record.
Year:	Year in which historic maximum escapement was recorded.

Target:	Management escapement targets, if available.
Comment:	Record any pertinent information which is not accounted for in other fields.
Ref No.:	Record bibliographic reference number(s).

4.15 LIFE HISTORY AND TIMING

Life History and Timing indicates when various life history activities occur for each fish species. Descriptions of the data which should be included in section 4.15 fields are given below. An example of a completed Life History and Timing section is given in Figure 16.

	Activity	Jan	Feb	Mar	Apr	May	Jun	Jul	Aug	Sep	Oct	Nov	Dec
14. LIFE HISTORY AND TIMING	Migration		1 a	1			T a	1.			1		17
Ref No.	Spawning	X,									X	XX	XX
2,9,D,-,5	Incubation		1 2										
and the second	Rearing		1.8								1 2		

Figure 16. Example of a completed section 4.15. Life History and Timing.

Ref No.: Record a bibliographic reference number.

Table:For each species and activity, mark with an "X" the half
months in which the life history stage occurs. THIS
SHOULD ONLY BE DONE WHERE SPECIFIC
INFORMATION EXISTS; GENERAL LIFE HISTORY AND
TIMING KNOWLEDGE SHOULD NOT BE INDICATED ON
THIS TABLE.

Where life history information exists from FISS, overwrite the "X"s recorded above with one of the following codes:

Fish Presence in Estuary	=	E
Fish Presence in Lower River	=	L
Peak	=	Р

Chapter 5. Complete Lake Data Entry Form

5.1 COMPLETE LAKE DATA ENTRY FORM

The Lake Data Entry Form is very similar to the Stream Data Entry Form. One form should be completed for each lake once information has been compiled and mapped. A blank Lake Data Entry Form is provided in Appendix 5. Photocopy this form and record information on the copy, or obtain a clean blank form for photocopying from MELP or print forms from the DFO web site (see Appendix 1 for contact information).

LAKE DATA ENTRY FORMS MUST BE COMPLETED FOR ALL WORK PERTAINING TO FISH AND FISH HABITATS.

The Lake Data Entry Form consists of 13 sections. Sections 5.2 through 5.10 pertain to the lake and include referencing information, lake information, provincial fisheries management objectives, enhancement and management activities, resource use information, fisheries potential and constraints, obstructions, land use and value/sensitivity. Sections 5.11 through 5.14 pertain to individual species or stocks of fish and include species/stock identification, fish distribution, harvest and use, and life history and timing. Sections 5.11 through 5.14 must be completed for each species or stock present in any given lake. Detailed descriptions on how to complete each section are provided in the following pages.

Numerous FISS codes are required to properly complete the Lake Data Entry Form. Codes are introduced and explained in the pages that follow. For easy reference, all FISS codes are listed in alphabetical order in Appendix 6.

5.2 REFERENCING INFORMATION

Referencing Information provides basic data about the lake as a whole. Descriptions of the data which should be included in section 5.2 fields are given below. An example of a completed Referencing Information section is given in Figure 17. Please note that Figure 17 is for example purposes only. Not all of the fields will be completed on any given form. For example, only the 37-digit watershed code OR the 45-digit watershed code need be filled-in. The 37-digit watershed code is preferred. If one of these codes is completed the last two lines concerning confluence and ILPs will be left blank. Conversely, if the watershed codes do not exist, either the confluence information OR the ILP information must be completed.

1. REFERENCING INFORMATION	
Lake Name	Alias #1
O, K, A, N, A, G, A, N, L, A, K, E Completed by Date (yy/mm/dd)	
D,E,A,S,M,O,N,D., ,G,E,O,R,G,E, 9,6 0,5 2,	and a second sec
Watershed Code (37 digits)	New Watershed Code (45 digits)
	3 1 0 - 0 0 0 0 0 0 - 0 0 0 0 - 0 0 0 0 - 0 0 0 0 0 -
-,0,0,0,-,0,0,0,-,0,0,0,0,0,0,0,0,0	0,0,0,0,-,0,0,0,0,-,0,0,0,-,0,0,0,-,0,0,0,-
Watershed Code (cont.)	New Watershed Code (cont.) Waterbody ID
	0,0,0,-,0,0,0,-,0,0,0 0,0,7,8,0,K,A,N
	1:50,000 Zone Easting Northing Outlet UTM
1:20,000 Map No. Project ID ILP No.	NAD 1:20,C Zone Easting Northing
^{ILPID} 8,2,L,0,7,1 T,0,9,6,1,6,8 0,0,0,0,6	8 3 P I L P L P J 1 1 2 9 0 5 0 5 5 6 2 1 9 8 4

Figure 17. Example of a completed section 5.2. Referencing Information.

- Lake Name: Gazetted name of the lake as listed in the Gazetteer of Canada or as printed on 1:50,000 NTS map.
- Alias 1: The most common local name or alias of the lake.
- Alias 2: Alternate local name or alias of the lake.
- **Completed By:** Last name, then a space, plus first initial of person compiling and/or updating the data forms and map.
- **Date:** Date of completion of form or update of form. Record as yy/mm/dd.
- Watershed Code: The 37-digit Hierarchical Watershed Code (HWC) from the 1:50,000 Watershed Atlas. MUST RECORD A WATERSHED CODE FOR ALL FISS INFORMATION. This code is presently the standard. This code may be obtained from several sources (Appendix 1).
- Lake Seq. No.: The 2-digit lake sequence number indicates the order of lakes relative to the river mouth. The lake closest to the river mouth would be number 1, the next closest lake would be number 2, etc. Obtain lake sequence numbers from the Watershed Atlas (Appendix 1) and record on the Data Entry Form.

New Watershed Code:

Code:A 45-digit code which is an extended version of the HWC. MUST
RECORD A WATERSHED CODE FOR ALL FISS INFORMATION.
This code will be the standard in the future; the 37-digit watershed
code is presently the standard. The 45-digit watershed code may
be obtained from several sources (Appendix 1).

Waterbody ID: A 9-digit code which uniquely identifies a lake. The first five digits are a unique combination of numbers, the last four digits are letters constituting an acronym for the watershed within which the waterbody is found (e.g. 00708HORS). Waterbody Identifiers may be obtained from several sources (Appendix 1).

1:50,000

Outlet ID: FOR LAKES WHICH DO NOT HAVE A WATERSHED CODE (i.e. lakes which are not on 1:50,000 maps or are not listed in the Watershed Atlas), the "Outlet ID" represents a unique spatial identifier located where the unidentified lake empties into the parent stream (i.e. its outlet). If the lake has no outlet, use the centre point of the lake as the "Outlet ID" point. The "Outlet ID" consists of the georeference information fields "Map No." and "ID". See the "Map and Georeference Fish and Fish Habitat Information" section of the manual for instructions on how to complete these fields. The "Outlet ID" field also consists of a box which always contains "P" for point type and "OUT" for outlet.

In addition to coding the confluence ID point, enter the Watershed Code for the parent stream, with "AA1" as the next level of digits. Additional uncoded lakes on the same parent stream are given sequential numbers (AA1, AA2, AA3, etc.).

- **Outlet UTM:** "Zone", "Easting" and "Northing" values of the lake outlet or nearest point. Only record Outlet UTM for lakes with no watershed code.
- **1:20,000 ILP ID:** The Interim Locational Identifier (ILP) is a temporary code applied to an unidentified waterbody on 1:20,000 maps. For each ILP, record the "Map No." on which the ILP was drawn, a unique "Project ID" and "ILP No." and the appropriate map datum (i.e. "NAD"). Details on how to use and record ILPs are given in Appendix 7.

The ILP ID also consists of a box which always contains "P" for point type and "ILP" for Interim Locational Identifier.

1:20,000 ILP UTM: For each ILP record the "Zone", "Easting" and "Northing" values. Only record ILP UTM for lakes with no watershed code, and if the data is not being referenced on a map.

5.3 LAKE INFORMATION

Lake Information provides basic data about the lake as a whole. Descriptions of the data which should be included in section 5.3 fields are given below. An example of a completed Lake Information section is given in Figure 18.

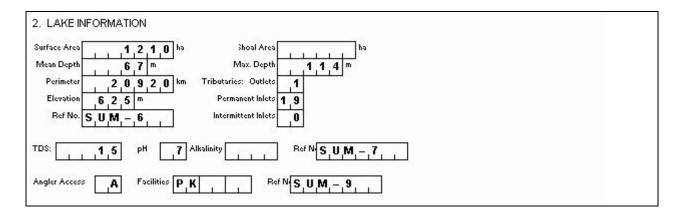


Figure 18. Examp	le of a com	pleted section 5.3.	Lake Information.
------------------	-------------	---------------------	-------------------

Surface Area:	In hectares.
Shoal (littoral) Area:	In hectares.
Mean Depth:	In metres.
Max. Depth:	In metres.
Perimeter:	In kilometers (to two decimal places).
Elevation:	In metres.
Tributaries:	Record the number of outlets, permanent inlets and intermittent inlets.
Ref No.:	Reference number for physical lake survey information.
TDS:	Surface measurement of total dissolved solids.
pH:	Surface measurement.
Alkalinity:	Surface measurement.
Ref No.:	Reference number for water chemistry information.

Angler Access: The method by which anglers access the lake. Record the most appropriate code from those listed below.

	Accessible by Air Accessible by Road Accessible by Water Restricted/Controlled Access Road to Near Lake then Walk Wilderness, No Road Access	= = = = =	I A M AR AW W
Facilities:	Note what significant facilities ex codes from those listed below.	ist on tl	he lake. Record up to three
	Fishing Lodge/Resort MOF Recreation Site Park	= = =	FL MF PK
Ref No.:	Reference number for facilities a	nd acc	ess information.

5.4 PROVINCIAL FISHERIES MANAGEMENT OBJECTIVES

Provincial Fisheries Management Objectives provides information about the overall fisheries management objectives of MELP for the lake as a whole. It does not provide information about the management objectives for individual fish species. Descriptions of the data which should be included in section 5.4 fields are given below. An example of a completed Provincial Fisheries Management Objectives section is given in Figure 19.

3. PROV	INCIAL F	FISHERIES MANAGEM	ENT OB.	IECTIVES			
Habitat type	$\mathbf{I}_{1}\mathbf{I}$	Management Objective 1	A	Management Objective 2	Н		

Figure 19. Example of a completed section 5.4. Provincial Fisheries Management Objectives.

Habitat Type: Record the habitat type as either a small or large lake.

Small Lake (<400 ha)	=	SL
Large Lake (≥400 ha)	=	LL

Management

Objective 1: Record the first level of management objectives as they relate to the status of sport fisheries or various efforts to preserve fish. No standardized accepted system exists at this time. A system applicable to small lakes management objectives has been proposed as follows:

Angler Use	=	А
Angler Use Low	=	AL
Angler Use Medium	=	AM
Angler Use High	=	AH
Maintain Walk In Status	=	MW
Preservation	=	Р
Preservation / Broodstock	=	PB
Preservation / Genetic Refugia	=	PG
Preservation / Research	=	PR

This system should be used if possible. Other regional systems may exist that have yet to be translated into this system. In this case enter a code of up to two letters, which has meaning for the system currently in use (e.g. Quality = L, Quantity = Q, Trophy = T, Wilderness = W).

Management

Objective 2: A second level of objective is related to the origin of fish and appropriate management. Record one of the following codes which are used for anadromous rivers:

Augmented *	=	А
Hatchery **	=	Н
Wild	=	W
Wild Indigenous	=	WI
Wild Naturalized	=	WN

- * Stocked with hatchery fish, but not dependent on hatchery for total production.
- ** Fishery is totally dependent on hatchery production.

5.5 ENHANCEMENT AND MANAGEMENT ACTIVITIES

Enhancement and Management Activities provides information about the actions taken to enhance and manage fish habitats. Descriptions of the data which should be included in section 5.5 fields are given below. An example of a completed Enhancement and Management Activities section is given in Figure 20.

lap No.	ID	Ту	pe	Activity Project	Start	Finish	Species		for with	Ref No.
	1.1	1	W	E H S G Not St	pecified 9,5	to 9 5	1 1			8 3 4 0
	1 1 1	<u>а</u>		Comment Spavynin	na aravel was ci	leaned a	lona the	lakesho	re of east Okanadan L	ake
		1	w	E,C,S, DROY	STOCK 0,2	to-	к.о. (C,T,	L,W,	S_U_M2
		1		Comment						
	8	and f	w	MSB Not St	pecified 9.0	to-	ко	8. 19. ⁶	1	8014
	L L L	1						SI 35 .	11	

Figure 20. Example of a completed section 5.5. Enhancement and Management Activities.

Georeference

Information: Consists of three components: "Map No.", "ID", and "Type". These items are described in detail in the "Georeference Fish and Fish Habitat Information" section of this manual.

Zones of interest in lakes can be associated with shorelines, including islands. Because the direction of flow in lakes is from the inlets towards the outlet, the downstream end of a zone will be nearest the outlet. If no map number and point ID are provided the information is tied by default to the whole lake, however a "W" must be recorded as the point type.

- Activity: Up to a four character code indicating habitat enhancement or management activity. Codes are listed in Appendix 8.
- **Project:** Up to a six-character code which references external data sources. Examples of external data sources include the HCF database or the SEP database. These letter codes are combined with number codes to distinguish each project (e.g. HCF237).
- Start to Finish: Years in which the project was or is active. If the project is still active leave the "Finish" field blank. Record the last two digits of the year.
- **Species:** Record the species codes for target species for enhancement/management activities if applicable. B.C. fish species and their codes are listed by taxonomic groupings in Appendix 9A, alphabetical order by common names in Appendix 9B and alphabetical order by codes in Appendix 9C.
- **Ref No.:** Record bibliographic reference number(s).

Note: Many of these activities will be linked to external databases. These external dataset linkages will provide additional summary information as needed. Examples of datasets that will be directly linked include:

- stocking records from the provincial release records database (RRDB)
- angling regulations synopsis (in future)
- **Comment:** Record any pertinent information which is not accounted for in other fields.

5.6 **RESOURCE USE INFORMATION**

Resource Use Information provides information about the type of activities occurring on the lake as a whole. Individual species records should be entered in section 5.13. Harvest and Use. Descriptions of the data which should be included in section 5.6 fields are given below. An example of a completed Resource Use Information section is given in Figure 21.

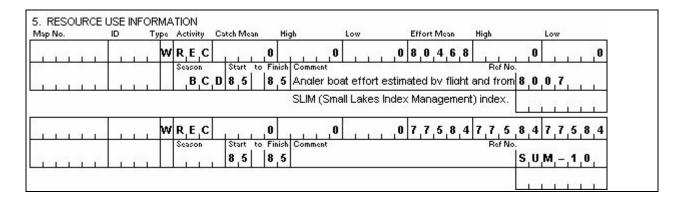


Figure 21. Example of a completed section 5.6. Resource Use Information.

Georeference
Information:Consists of three components: "Map No.", "ID", and "Type". These
items are described in detail in the "Georeference Fish and Fish
Habitat Information" section of this manual. Much of this data will
be applicable to the whole lake or stream.Activity:A code of up to three characters indicating the type of resource
use. Record the most appropriate code from the list below.Guides=AGU

=	COM
=	DOM
=	FLG
=	NAT
=	REC
=	VUE
	= = =

Catch: Record mean, high and low catch figures based on annual catch data. Where data is available in the Steelhead Harvest Analysis, SLIM or other external dataset, do not record information on this form. These data will be accessed electronically.

Effort: Record mean, high and low effort figures based on annual effort data. Where data is available in the Steelhead Harvest Analysis, SLIM or other external dataset, do not record information on this form. These data will be accessed electronically.

Season: Season of use; largely for angling. Record one to four of the codes listed below.

Winter	=	Α
Spring	=	В
Summer	=	С
Fall	=	D

- **Start To Finish:** Years in which the project was or is active. If the project is still active leave the "Finish" field blank. Record the last two digits of the year.
- **Comment:** Record any pertinent information which is not accounted for in other fields.

Ref No. Record bibliographic reference number(s).

5.7 FISH PRODUCTION POTENTIAL AND CONSTRAINTS

Fish Production Potential and Constraints provides information about activities which affect fisheries production. Land uses may only be referred to in this section if they have been documented as constraints. Otherwise, they should be recorded in section 5.9. Land Use. Descriptions of the data which should be included in section 5.7 fields are given below. An example of a completed Fish Production Potential and Constraints section is given in Figure 22.

Map	N N	ο.			ID		Т	ype	Ac	tivity	E F	<u> </u>	. Species	Comment	Ref No.
1	1	4	ų.	r.	1	î	аř	W	F	LW	C	M	ко	Lake levels must be consistent for Kokanee	8340
1	ĩ	а Ц	in T	12			ал 24			V Sala	ve.		n deest	shore spawners.	
1	ĩ	1	ĩ	I.	1	ļ	1	W	w	PA	C	H		Tributaries discharge chlorinated domestic	28K-22
ι.	T	25	ΞĒ.	13	1 1	- f	S.	100						sewage into lake.	

Figure 22. Example of a completed section 5.7. Fish Production Potential and Constraints.

Georeference

Information: Consists of three components: "Map No.", "ID", and "Type". These items are described in detail in the "Georeference Fish and Fish Habitat Information" section of this manual.

Activity: Activities with the potential to increase fish production are represented by codes of up to four letters. They consist of the Enhancement and Management Activities Codes listed in Appendix 8. Record the most appropriate code.

> General information and activities causing constraints on fish production are represented by codes of up to four letters. These codes are listed in Appendix 10. Record the most appropriate code.

P: Record one of the single-letter codes below to indicate the nature of the activity.

Potential for increasing fisheries production = P

Constraint on fisheries production = C

General information that has not been identified as either a potential or constraint to fisheries production = G

L: This is the value judgment of potential or constraint. Record one of the following options:

Low Potential/Constraint = L Average Potential/Constraint = M High Potential/Constraint = H

- **Species:** Record the code of the species which has the potential to experience increased production, or the species which is influenced by the constraint. B.C. fish species and their codes are listed by taxonomic groupings in Appendix 9A, alphabetical order by common names in Appendix 9B and alphabetical order by codes in Appendix 9C.
- **Comment:** For all entries, record additional information which qualifies data contained in other fields.
- **Ref No.:** Record bibliographic reference number(s).

5.8 OBSTRUCTIONS

Obstructions provides information about obstructions in the lake which affect fish, and lists the fish species which are affected. Do not enter information about an obstruction which has been removed either through natural causes or lake enhancement efforts. Descriptions of the data which should be included in section 5.8 fields are given below. An example of a completed Obstructions section is given in Figure 23.

7. OBSTR								40075		0.000.000																				
Map No.		10	т	ype	· •	ЭЬσ.	Heig	iht		Length		Sp	ecie	s Ble	ock	ed														
0,8,2,L	0 7 0	0,0	0 6	F	P	1 D	~	1	I_3		т		С	H	1	C_0	- 21	S	К	ж	1	्य		1	Ĵ	-1	ъ			
	с (23)	т п	4		C	Comm	ent	Pee	ers	Hvdro	Dar	n.										 B	lef No	2	9	K	- 1	6	12	
																													20	

Figure 23. Exa	ample of a com	pleted section 5.8.	Obstructions.
----------------	----------------	---------------------	---------------

Georeference Information:		l in det	nents: "Map No.", "ID", and "Type". These tail in the "Georeference Fish and Fish on of this manual.
Obstruction:	51		ich affect fish movements. Record the tter code from the list below.
	Beaver Dam Dam Hydro Dam Persistent Debris * Pump	= = = =	BD D HD PD PU

* Debris present for several years.

Height: Height of the obstruction in metres.

Length: Length of the obstruction in metres.

- **Species Blocked:** Record the code of the species which have been blocked by the obstruction. B.C. fish species and their codes are listed by taxonomic groupings in Appendix 9A, alphabetical order by common names in Appendix 9B and alphabetical order by codes in Appendix 9C.
- **Comment:** Record any additional information which will help define the obstruction more clearly.
- **Ref No.:** Record bibliographic reference number(s).

5.9 LAND USE

Land Use provides information about the types of land uses occurring in the vicinity of the lake. Descriptions of the data which should be included in section 5.9 fields are given below. An example of a completed Land Use section is given in Figure 24.

8. LAND USE	8	A.
Map No. ID Type L. Use Date (yy/mm/dd)	Comment	Ref No.
WUD960101	Many communities are based on the shores of Okanadan Lake.	8340
WF0960101	Forestry in the area affecting the stream flows into Okanagan Lake.	8340
WAG960101	Manv orchards exist along Okanagan Lake.	8340

Figure 24. Example of a completed section 5.9. Land Use.

Georeference Information:	Consists of three components: "Map No.", "ID", and "Type". These items are described in detail in the "Georeference Fish and Fish Habitat Information" section of this manual.
Land Use:	Types of land uses in the vicinity of the lake. Record the appropriate two-letter code from the list below.
	Land Use * = LU

Agriculture	=	AG
Bridge	=	BR
Forestry	=	FO
Industrial Processing	=	IP
Linear Development	=	LD
Mining	=	MI
Pipeline Crossing	=	ΡL
Placer Mining	=	PM
Parks	=	PR
Powerline Crossing	=	ΡX
Road	=	RD
Reserves	=	RE
Urban Development	=	UD

* General/unspecified land use.

Date: The date the land use was observed. Record as yy/mm/dd.

Comment: Record a brief description of the type of land use.

Ref No.: Record bibliographic reference number(s).

5.10 VALUE AND SENSITIVITY

Value and Sensitivity provides information about the type of value placed on the lake and the sensitivity of the fish habitats/stocks of that lake. This information helps to flag significant attributes of waterbodies such as potential for angling, recreation and aesthetic considerations. Descriptions of the data which should be included in section 5.10 fields are given below. An example of a completed Value and Sensitivity section is given in Figure 25.

Map No.	ID	Тур	pe Code	Value Comment	Ref No.
	1		W R E C	The analina effort on Okanaaan Lake is verv hiah and a maior part of tourism.	8 3 4 0
<u> </u> Map No.		Ту	pe Code	Sensitivity Comment	Ref No.
11111	ν T	പ്	W H A E	Protection of existing habitat is a priority, especially shore spawning for Kokanee.	8 3 4 0

Figure 25. Example of a completed section 5.10. Value and Sensitivity.

Georeference

- Information: Consists of three components: "Map No.", "ID", and "Type". These items are described in detail in the "Georeference Fish and Fish Habitat Information" section of this manual.
- Value Codes: The type of value attributed to a lake. Record the appropriate code from the list below.

Angling Sites	=	ANG
Viewing Sites	=	VUE
High Aesthetic Values	=	SEE
Recreational Values	=	REC

Note: These codes can be generated by field staff to meet the specific needs of local area planning. They are meant to be quite generic, with further information presented in the "Comment" field as required.

- **Value Comment:** Emphasize values where they are not adequately covered by the data.
- **Ref No.:** Record bibliographic reference number(s).
- Sensitivity Codes: The main component of a lake which is sensitive and most vulnerable to negative impacts. Record the appropriate code from the list below.

Sensitive Fish Stock = FIS Sensitive Habitat = HAB

Note: These codes can be generated by field staff to meet the specific needs of local area planning. They are meant to be quite generic, with further information presented in the "Comment" field as required.

Sensitivity Comment: Emphasize sensitivities where they are not adequately covered by the data.

Ref No.: Record bibliographic reference number(s).

5.11 SPECIES AND STOCK IDENTIFICATION

Species and Stock Identification begins the information records related to individual species and stocks. As multiple species and stocks likely occur in each lake, many

records will need to be completed. As a result, additional pages of sections 5.11 through 5.14 may be required. Descriptions of the data which should be included in section 5.11 fields are given below. An example of a completed Species and Stock Identification section is given in Figure 26.

10. SF	PECIES AND STOCK			
Species (Char Stock	Stock Type	Mgt Cls CDC Local	CDC Global
	RS	NS		G 5

Figure 26. Example of a completed section 5.11. Species and Stock Identification.

Species: Record the codes of ALL fish species found in the lake. B.C. fish species and their codes are listed by taxonomic groupings in Appendix 9A, alphabetical order by common names in Appendix 9B and alphabetical order by codes in Appendix 9C.

Stock

Characteristics: The characteristic residence and movement patterns of the fish stock. Record the appropriate code from the list below.

Adfluvial *	=	AD
Anadromous **	=	AN
Fluvial ***	=	FL
Resident ****	=	RS
Not Specified *****	=	NS

- * Spends part of life in lake and part in river.
- ** Spawn in river, migrate to ocean.
- *** Resident in river for entire life.
- **** Resident in lake for entire life.
- ***** Unknown.
- **Stock:** Distinguishes between fish of the same species which occupy more than one waterbody (e.g. *Nanoose* cutthroat). Record up to nine characters. Only complete this field if the stock is known.

Stock Type: Distinguishes between fish of the same stock based on the timing of migrations (e.g. *odd/even* pinks, *summer/winter* steelhead, *early/late* chinook). Record up to nine characters.

Stock Management

Classification: Identifies the nature of the stock and the degree of human intervention. Record the appropriate code from the list below.

Augmented *	=	А
Hatchery **	=	Н
Wild Indigenous	=	WI
Wild Naturalized	=	WN

- * Stocked with hatchery fish, but not dependent on hatchery for total production.
- ** Fishery is totally dependent on hatchery production.

Stock Status: Record stock status using the Conservation Data Centre's (CDC) global and local rankings. The CDC fields will not be required for many lake or stream systems. General CDC rankings are given below.

CDC Local - S1, S2, S3, S4, S5 CDC Global - G1, G2, G3, G4, G5

In addition to these rankings there are a number of variations and combinations.

Rankings are available on CDC tracking lists. Stock information is also available from the American Fisheries Society's Stock Status report (Nehlsen et al.). Known locations of rare fish are presented in the rare fish of B.C. draft.

5.12 FISH DISTRIBUTION

Fish Distribution indicates the presence of a fish species and describes the major activity of those fish. Complete one section 5.12 for each section 5.11 completed above. Descriptions of the data which should be included in section 5.12 fields are given below. An example of a completed Fish Distribution section is given in Figure 27.

11. FISH DISTR	IBUTION	
Map No.	ID Type Activity Comment	Ref No.
	WOBL Burbot are a sport fisherv in Okanadan	Lake. 8,0,0,2

Figure 27. Example of a completed section 5.12. Fish Distribution.

Georeference

Information: Consists of three components: "Map No.", "ID", and "Type". These items are described in detail in the "Georeference Fish and Fish Habitat Information" section of this manual.

In most cases the fish species' distribution will include the whole lake, and distribution information will be tied by default as an attribute to the whole lake. Actual distribution information might be included to indicate information such as Kokanee or sockeye shore spawning locations, and known lake char spawning shoals.

Activity: Describes the presence of fish and the major activity of those fish. Record the most appropriate code from the list below.

Holding or Staging Location	=	HOL
No Fish Caught	=	NFC
No Fish Observed (YUKON ONLY)	=	NFO
No Fish Present *	=	NFP
Fish Observed at this Point or Zone	=	OBL
Rearing Location	=	REA
Spawning in Estuary	=	SPE
Spawning Location **	=	SPL
Major Spawning Location	=	SPM
Unconfirmed Siting (YUKON ONLY)	=	UNC

- * Record NFP for areas that have been sampled according to Forest Practices Code methods and found to be barren of fish. Do not confuse *no fish present* (NFP) with *no fish caught* (NFC).
- ** In YUKON, all Salmon observed can be assumed to be spawning anywhere up to that point.
- **Comment:** Add details of distribution such as unique spawning location or heavy spawning.
- **Ref No.:** Record bibliographic reference number(s).

5.13 HARVEST AND USE

Harvest and Use indicates the harvest and use of individual species and stocks of fish. This is in contrast to section 5.6. Resource Use Information which relates to information about the whole lake. Much of this information will be obtained through electronic links with existing databases such as the Steelhead Harvest Analysis and SLIM. In this situation, do not record information on the Lake Data Entry Form. For non-linked information sources complete one section 5.13 for each section 5.11 completed above. Descriptions of the data which should be included in section 5.13 fields are given below. An example of a completed Harvest and Use section is given in Figure 28.

Aap No.		Type	Activity	Catch Mean	High	Effort Mean	High	CPU Mean	High
	1.2.10	, w	REC	1,5	1.01.1	2,1	la com	3 9 63	Lerral
5. 1998 SV 19	Q - V8 - 88	1	Season	Start to Fir	hish Comment	2000 - 100 - 20	12.20 18 200	- 1993 - SV - 1995	Ref No.
				7.1 9	.2				S.U.M 3

Figure 28. Example of a completed section 5.13. Harvest and Use.

Georeference Information:	Consists of three components: "Map No.", "ID", and "Type". These items are described in detail in the "Georeference Fish and Fish Habitat Information" section of this manual.
Activity:	Describes the type of use for individual species and stocks. Record the appropriate code from the list below.
	Guides=AGUCommercial=COMDomestic=DOMFishing Lodge=FLGNative=NATRecreational=RECViewing=VUE
Catch:	Mean and high annual catch figures from reports. Where data is available in the Steelhead Harvest Analysis, SLIM or other external dataset, do not record information on this form.
Effort:	Mean and high annual effort figures from reports. Where data is available in the Steelhead Harvest Analysis, SLIM or other external dataset, do not record information on this form.
CPUE:	Mean and high catch per unit effort (CPUE) figures from reports. Where data is available in the Steelhead Harvest Analysis, SLIM or other external dataset, do not record information on this form.
Season:	Season of use; largely for angling. Record one to four of the codes listed below.
	Winter = A Spring = B

Summer	=	С
Fall	=	D

Start to Finish:	Years in which the project was or is active. If the project is still active leave the "Finish" field blank. Record the last two digits of the year.
Comment:	Record any pertinent information which is not accounted for in other fields.
Ref No.:	Record bibliographic reference number(s).

5.14 LIFE HISTORY AND TIMING

Life History and Timing indicates when various life history activities occur for each fish species. Descriptions of the data which should be included in section 5.14 fields are given below. An example of a completed Life History and Timing section is given in Figure 29.

	Activity	Jan	Feb	Mar	Apr	May	Jun	Jul	Aug	Sep	Oct	Nov	Dec
13. LIFE HISTORY AND TIMING	Migration		1 7		L is								
Ref No.	Spawning											100	
S_C6_9_0	Incubation												
60 6888 60 508 60 50	Rearing	XX	X 3	(XX	X X	XX	X,X	: X >	X X	X X	X X	XX	XX

Figure 29. Example of a completed section 5.14. Life History and Timing.

Ref No.: Record a bibliographic reference number.

Table:For each species and activity, mark with an "X" the half months in
which the life history stage occurs. THIS SHOULD ONLY BE
DONE WHERE SPECIFIC INFORMATION EXISTS; GENERAL
LIFE HISTORY AND TIMING KNOWLEDGE SHOULD NOT BE
INDICATED ON THIS TABLE.

Where life history information exists from FISS, overwrite the "X"s recorded above with one of the following codes:

Fish Presence in Estuary	=	Е
Fish Presence in Lower River	=	L
Peak	=	Ρ

Chapter 6. Complete a Bibliography

Complete a Bibliography

A bibliography provides a complete listing of all reference materials referred to in the main body of a document. On Data Entry Forms, bibliographic information is recorded using a reference number under the headings "Ref No.". These reference numbers are unique for each different reference. This coding system allows attribute information recorded on the Data Entry Forms to be linked to a bibliographic reference (Figure 30). The bibliographic reference in turn allows the original referenced information source to be found.

Reference No.: A19511	Reference Type: Reference Year 16 1995				
Author(s): McPhail, D.		Author Type: I			
Title: Records of fish caught in freshwater on the QCI / Haida Gwaii					
Description: 5pp. Prepared by the Fisheries Centre, University of B.C.					
Location: Fisheries Centre, UBC, Vancouver					

Figure 30. Example of a completed bibliographic reference.

Unique reference numbers for those references not already included in FISS must be generated. One copy of each new reference cited MUST be delivered to MELP with reference numbers clearly marked on the front cover.

Follow the instructions below when completing bibliographic references. Refer to Appendix 11 for detailed standards used for bibliographic data compilation in FISS.

Reference No.: Record the unique bibliographic reference number of the reference. If a reference covers more than one location it should be assigned a reference number only once. To view a listing of existing codes access the MELP or DFO home pages (see Appendix 1). To obtain appropriate new codes contact Gordon Oliphant at MELP in Victoria (see Appendix 1 for contact information).

- **Reference Type:** The nature of the reference. Record the appropriate code from Table 2.
- **Reference Year:** Record the year the reference was published.
- Author(s):List the name(s) of the author(s) of the reference (see Appendix
11).
- Author Type: Indicates if the reference was written by an individual or an organization. Record one of the codes below.

Individual	=	I
Organization	=	0

- Title:Record the complete title of the reference, including subtitles (see
Appendix 11).
- **Description:** Record the balance of the citation including name and location of publisher or name, volume and issue of journal, and number of pages (see Appendix 11).
- **Location:** Record the physical location where the reference can be found.

Table 2. Codes for different types of references.

REFERENCE TYPE	CODE
Government Report	1
Unpublished Government Report	2
Unpublished Government Record	3
Consultant Report	4
Personal Information/ Communication	5
Letter	6
Proceeding	7
Regulation Synopsis	8
Published Book (private)	9
Thesis	10
Мар	11
Newspaper Article	12

Aerial Photograph	13
Photographs	14
Journal/Magazine Article	15
University Study (non-thesis)	16
Company (e.g. Alcan)	17
Summarization from Non-FISS Government Database	18

Appendix 1. Contacts for Information Resources

General Inquiries

- Gordon Oliphant Ministry of Fisheries, Fisheries Inventory Section Mailing Address: P.O. Box 9359 Stn. Prov. Govt. Street Address: 1 - 780 Blanshard Street Victoria BC V8W 9M2 phone: (250) 356-9938 fax: (250) 356-1202 email: goliphan@fwhdept.env.gov.bc.ca
- Brad Mason DFO, Habitat Management Division 327 - 555 West Hastings Street Vancouver BC V6B 5G3 phone: (604) 666-7015 fax: (604) 666-8874 email: MASONB%AM%VANHQ4@MR.PBS.DFO.CA

Existing FISS Maps

Digitization of maps is an ongoing process and will not be complete for some time to come. In the meantime current hardcopies of all BC 1:50,000 FISS maps are available from:

 Archetype Print 459 - 409 Granville Street Vancouver BC V6C 1T2 phone: (604) 602-0282 fax: (604) 602-0283

Maps must be requested by the NTS map number (e.g. 92G07). Each map costs \$3 plus tax and shipping.

Please note that Archetype Print carry FISS maps as a service to MELP and DFO and do not keep track of what data is on the maps. If they do not have a copy of a map, there probably is no point information on that map. This, however, should be confirmed by contacting Gordon Oliphant at MELP headquarters in Victoria (see "General Inquiries").

Existing FISS Bibliography

In the near future the existing FISS bibliography may be viewed on:

- MELP home page at: http://www.env.gov.bc.ca
- DFO home page at: http://habitat.pac.dfo.ca

Blank Data Entry Forms

Blank Stream and Lake Data Entry Forms may presently be obtained from:

• Gordon Oliphant at MELP headquarters in Victoria (see "General Inquiries"). One copy of each form will be provided for photocopying purposes.

In the near future these forms will be available for downloading from:

• DFO home page at: http://habitat.pac.dfo.ca

Watershed Codes

Watershed codes may be obtained from any of three sources:

- BC Watershed Atlas. Must have access to a GIS or Map Browser and the Internet. The Watershed Atlas is available for viewing at the DFO home page: http://habitat.pac.dfo.ca. The first screen up is the Fisheries Habitat Inventory and Information Program (FHIIP) screen. Select the hypertext: "Interactive Fish Habitat Maps" and follow the instructions provided.
- MELP home page. Must have access to the Internet. Enter the URL: http://www.env.gov.bc.ca/fsh/ids/dman/ Select the hypertext : "Find the Watershed Codes of Waterbodies". Enter criteria to be used for the query and click on the "submit" button. A table will appear listing the Watershed Code, Sequence Number, Type, Primary Map, UTM Zone, UTM Northing, UTM Easting, Gazetted Name and Alias.
- Gordon Oliphant at MELP headquarters in Victoria (see "General Inquiries"). Please note that the Internet is the standard for providing watershed codes and assistance will be given regarding how to use the web sites.

Waterbody Identifiers

Waterbody Identifiers may be obtained from:

- BC Watershed Atlas. Follow the instructions given under "Watershed Codes".
- Gordon Oliphant at MELP headquarters in Victoria (see "General Inquiries").

SISS/RAB Codes

SISS/RAB Codes for streams or watersheds may be obtained from the locations listed below. Please note that SISS/RAB codes do not exist for all streams in B.C. and exist for only a few lakes.

- MELP home page. Must have access to the Internet. Enter the URL: http://www.env.gov.bc.ca/fsh/ids/dman/ Select the hypertext : "Stream Query (includes RAB codes)". Enter criteria to be used for the query and click on the "submit" button. A table will appear listing the Watershed Code, RAB Code, Stream Length, Gazetted Name and Alias.
- Gordon Oliphant at MELP headquarters in Victoria (see "General Inquiries").

Lake Sequence Number

Lake Sequence Numbers may be obtained from:

• BC Watershed Atlas. Follow the instructions given under "Watershed Codes".

Reference Numbers

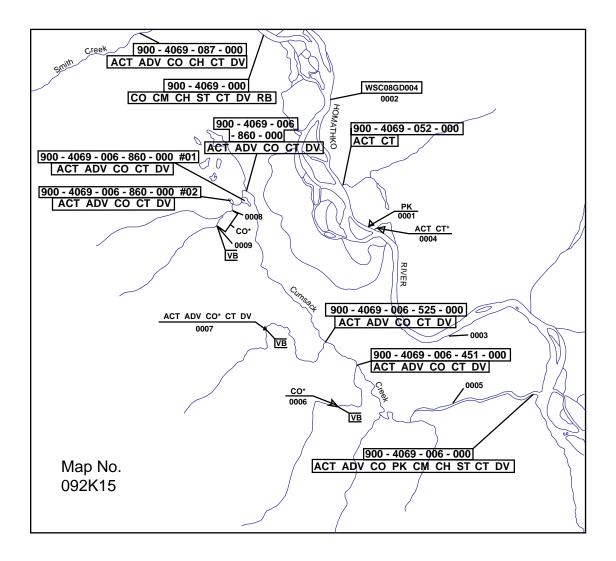
To obtain appropriate new reference numbers contact:

• Gordon Oliphant at MELP headquarters in Victoria (see "General Inquiries").

Appendix 2. Example of a FISS Map

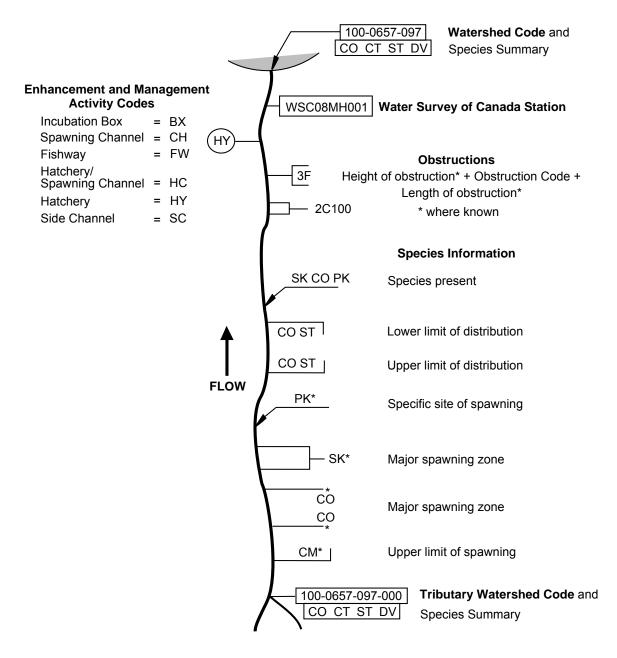
Example of a FISS Map

While the map below is representative of a FISS map it is not a true FISS map. For demonstration purposes roads and contour lines have been omitted.



Appendix 3. FISS Map Symbols

FISS Map Symbols



Appendix 4. Stream Data Entry Form

1. REFERENCING INFORMATION Stram Nues Alis # 1 Completed by Date (pyInn/dd) Alis # 1 Vateriked Code (27 dyin) New Vateriked Code (46 dyin) Vateriked Code (code) New Vateriked Code (66 dyin) Vateriked Code (code) New Vateriked Code (code) Vateriked Code (code) New Vateriked Code (code) 150,000 Map No. D 150,000 Map No. D 150,000 Map No. D 150,000 Map No. D 120,000 Map No. D 120,000 Map No. D VATER UNEVY CALADOR Northing 120,000 Map No. D VATER UNEVY CALADOR Station No. Ford No. VATER UNEVY CALADOR Station No. Ford No. VATER UNEVY CALADOR Station No. Ford No. 120, PV 0 S International Station No. Ford No. 120, PV 0 S International Station No. Ford No. 120, PV 0 S International Station No. Ford No. 120, PV 0 S <t< th=""><th>STREAM DATA ENTRY FORM</th><th></th></t<>	STREAM DATA ENTRY FORM	
Completed by Dec (pytom/d) Alls #2 Viscende Code (27 digits) Viscende Code (27 digits) Viscende Code (cost) Viscende Code (cost)		
Viteraked Code (37 digite) New Wateraked Code (60k) Viteraked Code (30k) New Wateraked Code (60k) Viteraked Code (30k) New Wateraked Code (60k) Viteraked Code (20k) New Wateraked Code (60k) Viteraked Code (20k) New Wateraked Code (60k) Viteraked Code (20k) New Wateraked Code (20k) Viteraked Code (20k) New Wateraked Code (20k) 150,000 Mis No. 150,000 Mis No. 150,000 Mis No. 120,000 Mis No. 120,000 Mis No. 120,000 Mis No. Viteraked Code (20k) Name Viteraked Code (20k) Nam		
Unit is in the init is in the init is in the init is init init init init init init i		
1 1		
Watersheld Code (cost.) New Watersheld Code (cost.) 150,000 Map No. D 150,000 Northing 120,000 Map No. Project ID ILP No. NAD 120,20e. Esting Northing 120,000 Map No. Project ID ILP No. NAD 120,20e. Esting Northing 120,000 Map No. Project ID ILP No. NAD 120,20e. Esting Northing 120,000 Map No. Project ID ILP No. NAD 120,20e. Esting Northing 120,000 Map No. D Station No. Ref No. Northing Loc. Ref Map No. D Station No. Ref No. Northing Loc. Ref Map No. D Station No. Ref No. Northing Loc. Ref Map No. D Station No. Ref No. Northing Station No. Ref No. Northing Northing Northing Loc. Ref Map No. D Station No. Ref No. Northing Loc. Ref Map Northing	Watershed Code (cont.) New Watershed Code (cont.)	
150,000 Map No. Project ID IS0,000 Zone Excling Northing 1:20,000 Map No. Project ID IP No. NAD 1:20,02 cone Excling Northing 1:20,000 Map No. Project ID IP No. NAD 1:20,02 cone Excling Northing 2. STREAM INFORMATION Station No. Ref No. Northing Northing Use Ref I P V C IIIIIIIIIIIIIIIIIIIIIIIIIIIIIIIIIIII	Watershed Code (cont.)	
150,000 Map No. Project ID IS0,000 Zone Excling Northing 1:20,000 Map No. Project ID IP No. NAD 1:20,02 cone Excling Northing 1:20,000 Map No. Project ID IP No. NAD 1:20,02 cone Excling Northing 2. STREAM INFORMATION Station No. Ref No. Northing Northing Use Ref I P V C IIIIIIIIIIIIIIIIIIIIIIIIIIIIIIIIIIII	SISS/BAB Code (21 digits)	
120,000 Mtep No. Project ID ILP No. NAD 1.20,02 Zote Esting Northing 2. STREAM INFORMATION WATER SURVEY OF CANADA STATIONS Station No. Ref No. Northing Loc. Ref Image: Northing Image: Northing Image: Northing Image: Northing Market No. P W S C Image: Northing Image: Northing Image: Northing VATER GUNATI'S TATIONS P W S C Image: Northing Image: Northing WATER GUNATI'S TATIONS Image: Northing Image: Northing Image: Northing Station No. Ref No. Ref No. Image: Northing Ico. Ref P W G S Image: Northing Image: Northing Market Northing P W G S Image: Northing Image: Northing Station No. Ref No. Ref No. Image: Northing Ico. Ref No. P W G S Image: Northing Image: Northing Market North North ADD MANAGEMENT ACTIVITIES Market North Image: Northing Image: North Image:		
2. STREAM INFORMATION WATER SUMPYOF CANADA STATIONS Map No. 2. STREAM INFORMATION WATER SUMPYOF CANADA STATIONS Map No. 2. STREEM INFORMATION WATER SUMPYOF CANADA STATIONS Map No. 2. STREAM INFORMATION WATER SUMPYOF CANADA STATIONS Map No. 2. STREAM INFORMATION WATER SUMPYOF CANADA STATIONS Map No. 2. STREAM INFORMATION WATER SUMPYOF CANADA STATIONS Map No. 2. STREAM INFORMATION WATER SUMPYOF CANADA STATIONS Map No. 2. STREAM INFORMATION WATER SUMPYOF CANADA STATIONS Map No. 3. PROVINCIAL FISHERIES MANAGEMENT OBJECTIVES Station No. Prove S A THE SUMPYOF CANADA STATIONS Management Objective 1 A THE SUMPYOF CANADA STATIONS Map No. D Type Activity Project Station No. Prove S A THE SUMPYOF CANADA STATIONS Management Objective 2 A THE SUMPYOF CANADA STATIONS Map No. D Type Activity Project Station No. Prove S A THE SUMPYOF CANADA STATIONS Management Objective 2 A THE SUMPYOF CANADA STATIONS Station No. Prove S A THE SUMPYOF CANADA STATIONS	1:50,000 Map No. ID 1:50,000 Zone Easting	Northing
MATER SURVEY OF CANADA STATIONS Loc. Ref D P Station No. Ref No. Imp. No. D P S Imp. No. Ref No. Imp. No. D P S Imp. No. Ref No. Imp. No. D P S Imp. No. Ref No. Imp. No. D P S Imp. No. Ref No. Imp. No. ID P S Imp. No. Ref No. Imp. No. ID P V S Imp. No. Ref No. Imp. No. ID P V S Imp. No. Ref No. Imp. No. ID P V S Imp. No. Imp. No. Ref No. Imp. No. ID Type Activity Project Station No. Ref No. Imp. Imp. Imp. Imp. Imp. Imp. Imp. Imp.	1:20,000 Map No. Project ID ILP No. NAD 1:20,C Zone Eastin	ng Northing
MATER SURVEY OF CANADA STATIONS Loc. Ref D P Station No. Ref No. Imp. No. D P S Imp. No. Imp. No. Imp. No. D P S Imp. No. Imp. No. Imp. No. D P S Imp. No. Imp. No. Imp. No. D P S Imp. No. Ref No. Imp. No. ID P V S Imp. No. Ref No. Imp. No. ID P V S Imp. No. Ref No. Imp. No. ID P V S Imp. No. Ref No. Imp. No. ID P V S Imp. No. Imp. No. Ref No. Imp. No. ID Type Activity Project Station No. Ref No. Imp.		
Lec. Ref Lec	WATER SURVEY OF CANADA STATIONS	
WATE BOULT STATIONS Map No. D Station No. Ref No. Image: Station No. Ref No. Ref No. Image: Station No. Image: Station No. Ref No. Image: Station No. Image: Station No. Ref No. Image: Station No. Image: Station No. Image: Station No. Image: Station No. Image: Station No. Image: Station No. Image: Station No. Image: Station No. Image: Station No. Image: Station No. Image: Station No. Image: Station No. Image: Station No. Image: Station No. Image: Station No. Image: Station No. Ima		1
Map No. ID Station No. Ref No. Station No. Ref No. I.eve. Ref P V S I.eve. Ref Management Objective 1 Management Objective 2 S I.eve. Notation Ref Management Objective 2 S S I.eve. Notation Ref Management Objective 1 Management Objective 2 S I.eve. Notation Ref I.eve. Notation Ref Notation Ref I.eve. Notation Ref Map No. ID Type Activity Project State Notation Ref I.eve. Notation Ref I.eve. Notation Ref I.eve. Notation Ref I.eve. Notation Ref I.eve. Notation Ref I.eve. Notation Ref I.eve. Notation Ref I.eve. Notation Ref I.eve. Notation Ref		
WATER GULLITY STATIONS WATER GULLITY STATIONS Misp No. ID Station No. Ref No. I.L. P.V. Q. S I.L. I.L. I.L. J. POVINCIAL FISHERIES MANAGEMENT OBJECTIVES Management Objective 1 Management Objective 2 I.L. 4. ENHANCEMENT AND MANAGEMENT ACTIVITIES Management Objective 2 I.L. I.L. I.L. Map No. D Type Activity Project Statt Finich Species Ref No. I.L. I.L. I.L		-
Map No. ID Station No. Ref No. I. I		
Image: State of the state	Map No. ID Station No. Ref No.	1
Image: Second		8
3. PROVINCIAL FISHERIES MANAGEMENT OBJECTIVES Sitex Type Management Objective 1 Management Objective 2 4. ENHANCEMENT AND MANAGEMENT ACTIVITIES Map No. ID Type Activity Project Start Finich Species Ref No. Comment		- C
bits Type Management Objective 1 Management Objective 2 4. ENHANCEMENT AND MANAGEMENT ACTIVITIES Map No. 10 Type Activity Projec Start Finich Species Ref No.]
4. ENHANCEMENT AND MANAGEMENT ACTIVITIES Map No. ID Type Activity Project Start Finich Species Ref No. III III IIII IIIIIIIIIIIIIIIIIIIIIIIIIIIIIIIIIIII	3. PROVINCIAL FISHERIES MANAGEMENT OBJECTIVES	
Map No. ID Type Activity Project Start Finish Species Ref No. I </td <td>bitat Type Management Objective 1 Management Objective 2</td> <td></td>	bitat Type Management Objective 1 Management Objective 2	
		Ref No.
	Comment	
I I	to	
Image:	Comment	
· · · · · · · · · · · · · · · · · · ·		
Image:		
I I		
I I		
Comment Comment Image: Comment Image: Comment Image: Comment Comment Image: Comment Image: Comment Image: Comment Comment Image: Comment Image: Comment Image: Comment Image: Comment Image: Comment Image: Comment Image: Comment Image: Comment Image: Comment Image: Comment Image: Comment Image: Comment Image: Comment Image: Comment Image: Comment Image: Comment Image: Comment Image: Comment		
I I		
Image: Comment Image: Comment Image: Comment Image: Comment Image: Comment Image: Comment Image: Comment Image: Comment Image: Comment Image: Comment Image: Comment Image: Comment Image: Comment Image: Comment Image: Comment Image: Comment Image: Comment Image: Comment Image: Comment Image: Comment Image: Comment Image: Comment Image: Comment Image: Comment Image: Comment Image: Comment Image: Comment Image: Comment Image: Comment Image: Comment Image: Comment Image: Comment Image: Comment Image: Comment Image: Comment		
Image: Comment Image: Comment Image: Comment Image: Comment Image: Comment Image: Comment Image: Comment Image: Comment Image: Comment Image: Comment Image: Comment Image: Comment Image: Comment Image: Comment Image: Comment Image: Comment Image: Comment Image: Comment Image: Comment Image: Comment Image: Comment Image: Comment Image: Comment Image: Comment Image: Comment Image: Comment Image: Comment Image: Comment Image: Comment Image: Comment Image: Comment Image: Comment Image: Comment Image: Comment Image: Comment Image: Comment Image: Comment Image: Comment Image: Comment Image: Comment Image: Comment Image: Comment Image: Comment Image: Comment Image: Comment Image: Comment Image: Comment Image: Comment Image: Comment Image: Comment Image: Comment Image: Comment Image: Comment Image: Comment Image: Comment Image: Comment Image: Comment Image: Comment Image: Comment Image: Comment Image: Comment Image: Comment Image: Comment Image: Comment Image: Comment Image: Comment	그 같이 다 나라 다 다가 다리 다 나라 다 같아. 다리 다 나라 다 다가 다친 다 나라 다 다가 다 다.	
Image: Comment Image: Commen		
Comment	Comment	
		81 878 878 B
Comment	Comment	

			AM DATA ENTRY FOR	M Stream Name_	
. RESOURCE Nap No.	USE INFORMA ID Type	TION Activity Catch Mean	High Low	Effort Mean High	Low
nap nao.		Activity Catchinean			
Anna an Anal	a way have a	Season Start to I	Finish Comment	Ref M	lo.
121 10 101	b est tol d		3 m - 12		a na mana a d
					8
IN T IN		متولق			
		Season Start to I	Finish Comment	Ref M	lo.
			1		
	3/18 - 3/	\$53 5/18 2/05	1002 25 20 202 20 20	18 16 18 18 18 18	6 81 18 808 18
		Season Start to I	Finish Comment	Ref M	
					The second second second
1 1 1 1 1			21.0		
					ليتتبينا
		Season Start to	Finish Comment	Ref M	
			1.1		
					l r cr m r l
	<u>г т</u>		T		
	L ří ř. L L				
		Season Start to	Finish Comment	Ref M	lo.
6. FISH PRODU	ICTION POTENT	TIAL AND CONSTRA	AINTS		
Map No.	ID Туре	Activity P L Spe	cies Comment		Ref No.
			- 2017		
					a na ma na
					1
11111					liniil
3969 - 181 - 2253	a 1600 8000 a				a al icada socia isc
	1 1 1 1				
			<u> </u>		
<u> </u>					
				3	
<u> </u>					
			<u> </u>		

	STREAM DATA ENTRY FORM Stream Name	
7. OBSTRUCTIONS	na Oka Hilaba Juanak Sanata Bladud	
Map No. ID T	ype Obs. Height Length Species Blocked	
	Comment Ref No.	
		<u> </u>
	Comment Ref No.	
	Comment Ref No.	
	Comment Ref No.	
	1 2026 22.60 60 60 60 70 70 70 70 70 70 70 70 70 70 70 70 70	
and an even if some of		
	Comment Ref No.	
8. LAND USE	L	
	ype L. Use Date (yy/mm/dd) Comment F	Ref No.
100 12 100 Anno 1		20.000 200 02
nin ni		
		<u>, , , , , , , , , , , , , , , , , , , </u>
		T DI DI T
11111 III		11111
	L	
9. VALUE AND SENSITIV	TY	
Map No. ID T	ype Code Value Comment F	Ref No.
		T FOT TOT T
	ype Code Sensitivity Comment F	Ref No.
		10
		THE PLAN
		T FT TO T

STREAM DATA ENTRY FORM Stream Name	
10. SPECIES AND STOCK IDENTIFICATION	
Species Char Stock Stock Type Mgt Cls CDC Local CDC Glob	al
Ligada eta na anganega kana gana ka kana sa anganga kasa	
11. FISH DISTRIBUTION	
Map No. ID Type Activity Comment	Ref No.
	CT TO T P
	er er e
12. HARVEST AND USE	10
Map No. ID Type Activity Catch Mean High Effort Mean High CPU Mean	High
Season Start to Finish Comment	Ref No.
	ENT FOL OF FOR
13. ESCAPEMENT Species 10 Yr. Period 10 Yr. Mean 10 Yr. Max. Period of Record Max. Year	Target
	- siges
Comment Ref No.	<u>, , , , , , , , , , , , , , , , , , , </u>
l Activity Jan Feb Mar Apr May Jun Jul Aug Sep Oct Nov Dec	
14. LIFE HISTORY AND TIM Migration	
Ref No. Spowning	
Rearing Rearin	
	12
10. SPECIES AND STOCK IDENTIFICATION	
Species Char Stock Stock Type Mgt Cls CDC Local CDC Glob	al
11. FISH DISTRIBUTION	D.(N.
Map No. ID Type Activity Comment	Ref No.
12. HARVEST AND USE	
Map No. ID Type Activity Catch Mean High Effort Mean High CPU Mean	High
Season Start to Finish Comment	Ref No.
	TTTTTT.
13. ESCAPEMENT Species 10 Yr. Period 10 Yr. Mean 10 Yr. Max. Period of Record Max. Year	Target
	Target
Comment Ref We	
Activity Jan Feb Mar Apr May Jun Jul Aug Sep Oct Nov Dec	
14. LIFE HISTORY TIMING Migration	
Ref No.	
I I	

Appendix 5. Lake Data Entry Form

LAKE DATA ENTRY FORM	
1. REFERENCING INFORMATION	
Lake Name Alias #1	
Completed by Date (yy/mm/dd) Alias #2	
Watershed Code (37 digits) New Watershed Code (45 digits)	
Watershed Code (cont.)	
Watershed Code (cont.)	body ID
1:50,000 Map No. ID 1:50,000 Zone Easting Northing	
Outlet ID POUT Outlet UTM 1:20,000 Map No. Project ID ILP No. NAD 1:20,0 Zone Easting	Northing
2. LAKE INFORMATION	s da konte densi ale f
Surface Area ha Shoal Area ha	
Mean Depth m Max. Depth m	
Perimeter km Tributaries: Outlets	
Elevation m Permanent Inlets	
Ref No. Intermittent Inlets	
TDS:	
Angler Access Facilities Ref No.	
3. PROVINCIAL FISHERIES MANAGEMENT OBJECTIVES Habitat type Habitat typ	
4. ENHANCEMENT AND MANAGEMENT ACTIVITIES	
Map No. ID Type Activity Project Start Finish Species	Ref No.
	тетет
Comment	rant
to-	
	TELET
	теген
	1 1 1 1 1 1
to-	
to-	
Comment	
	TUUT

			LAKE [DATA ENTR	RY FORM	Lake	Name	
5. RESOURCE Map No.		ATION Activity	Catch Mean	High	Low	Effort Mean	High	Low
100 00 000	1000	25.25	202 0.03	22.22	0.000 00 00	01 232 D	12 232 0	
		Season	Start to	Finish Comment			Ref No.	
	10110	i na s		ar e				ina na a
		~	~			v	8-1	
TT T TT	ICT T	181	L pr n		linin	TETT	T	1 1 1 1 1
		Season		Finish Comment			Ref No.	
				1. J. 185				
202 18 232	8/18 20	2002	3/14 2/15	8377 181 18	288 78 80	22 8/28 22		
		Season	Start to	Finish Comment			Ref No.	
1111				31 10			<u> </u>	1111
	1 1	1		1	1	1		1 1 1 1 1
1111		Season	Start to	Finish Comment			Ref No.	
							i	
		a)	<u>.</u>	85	ay	4 18	يا	<u></u>
	+ · · · +	Season	Start to	Finish Comment			Ref No.	
11111		1		1				
							L	
5. FISH PROD Map No.	UCTION POTE	NTIAL AN Activity	ID CONSTR/ P L Spe				Bof	No.
114p 110.								
				-				
Γ							Ĭ	
				<u> </u>			1	
							3 1	
	L I I I							
птп			(2010) CH				ī	
				1			. 1	
							1	
				<u>.</u>			1	
 				<u> </u>				
								<u> </u>

LAKE DATA ENTRY FORM Lake Name _	
7. OBSTRUCTIONS Map No. ID Type Obs. Height Length Species Blocked	
Comment Ref No	<u> </u>
Ref No	o.
Comment Ref No	<u> </u>
8. LAND USE	D.(N)
Map No. ID Type L. Use Date (yy/mm/dd) Comment	Ref No.
	t the latence strends stor whe
9. VALUE AND SENSITIVITY Map No. ID Type Code Value Comment	Ref No.
Map No. ID Type Code Sensitivity Comment	Ref No.

	LAKE DATA ENTRY FORM Lake Name
10. SPECIES AND STOCK IDEI	
Species Char Stock	Stock Type Mgt Cls CDC Local CDC Global
11. FISH DISTRIBUTION	
Map No. ID Type	Activity Comment Bef No.
12. HARVEST AND USE Map No. ID Type	Activity Catch Mean High Effort Mean High CPU Mean High
ing ites i type	
	Season Start to Finish Comment Ref No.
	Assimise has Eak Mar Ann Mar her hel Ann San Ont New Dar
	Activity Jan Feb Mar Apr May Jun Jul Aug Sep Oct Nov Dec
13. LIFE HISTORY AND TIMING	
Ref No.	Spawning
	Incubation
	Rearing Rearing
10. SPECIES AND STOCK IDE	NTIFICATION
Species Char Stock	Stock Type Mgt Cls CDC Local CDC Global
11. FISH DISTRIBUTION	
	Activity Comment Ref No.
	Activity Comment Ref No.
Map No. ID Type	
Map No. ID Type	
Map No. ID Type I I I I I I I I	
Map No. ID Type	
Map No. ID Type I I I I I I I I	
Map No. ID Type	
Map No. ID Type I I I I I I I I I I I I I I I I I I I I I I I I I I I I I I I I I I I I I	
Map No. ID Type I I I I I I I I I I I I I I I I I I I I I I I I I I I I I I I I I I I I I	
Map No. ID Type I I I I I I <td< td=""><td></td></td<>	
Map No. ID Type I I I I I I I I I I I I I I I I I I I I I I I I I I I I I I I I I I I I I I I I I I I I I I I I I I I I I I I I I I I I I I I I I I I I I I I I I I I I I I I I I I I I I I I I I I I I <td< td=""><td></td></td<>	
Map No. ID Type I I I I I I <td< td=""><td></td></td<>	
Map No. ID Type I I I I I I I I I I I I I I I I I I I I I I I I I I I I I I I I I I I I I I I I I I I I I I I I I I I I I I I I I I I I I I I I I I I I I I I I I I I I I I I I I I I I I I I I I I I I <td< td=""><td>Activity Catch Mean High Effort Mean High CPU Mean High Activity Catch Mean High Effort Mean High L L L Season Start to Finish Comment Ref No. Ref No.</td></td<>	Activity Catch Mean High Effort Mean High CPU Mean High Activity Catch Mean High Effort Mean High L L L Season Start to Finish Comment Ref No. Ref No.
Map No. ID Type I I I I I I I I I I I I I I I I I I I I I I I I I I I I I I I I I I I I I I I I I I I I I I I I I I I I I I I I I I I I I I I I I I I I I I I I I I I I I I I I I I I I I I I I I I I I I I I I I I I I I I	Activity Catch Mean High Effort Mean High CPU Mean High
Map No. ID Type I I I I I I I I I I I I I I I I I I I I I I I I I I I I I I I I I I I I I I I I I I I I I I I I I I I I I I I I I I I I I I I I I I I I I I I I I I I I I I I I I I I I I <td< td=""><td>Activity Catch Mean High Effort Mean High CPU Mean High Activity Catch Mean High Effort Mean High CPU Mean High Season Start to Finish Comment Ref No. Ref No.</td></td<>	Activity Catch Mean High Effort Mean High CPU Mean High Activity Catch Mean High Effort Mean High CPU Mean High Season Start to Finish Comment Ref No. Ref No.
Map No. ID Type I I I I I I I I I I I I I I I I I I I I I I I I I I I I I I I	Activity Catch Mean High Effort Mean High CPU Mean High Activity Catch Mean High Effort Mean High CPU Mean High Season Start to Finish Comment Ref No. High High
Map No. ID Type I I I I I I I I I I I I I I I I I I I I I I I I I I I I I I I	Activity Catch Mean High Effort Mean High CPU Mean High Activity Catch Mean High Effort Mean High CPU Mean High Season Start to Finish Comment Ref No. High High
Map No. ID Type I I I I I I I I I I I I I I I I I I I I I I I I I I I I I I I	Activity Catch Mean High Effort Mean High CPU Mean High Activity Catch Mean High Effort Mean High CPU Mean High Season Start to Finish Comment Ref No. High High
Map No. ID Type I I I I I I <td< td=""><td>Activity Catch Mean High Effort Mean High CPU Mean High Activity Catch Mean High Effort Mean High CPU Mean High Season Start to Finish Comment Ref No. High High</td></td<>	Activity Catch Mean High Effort Mean High CPU Mean High Activity Catch Mean High Effort Mean High CPU Mean High Season Start to Finish Comment Ref No. High High
Map No. ID Type I I I I I I I I I I I I I I I I I I I I I I I I I I I I I I I I I I I I I I I I I I I I I I I I I I I	Activity Catch Mean High Effort Mean High High Activity Catch Mean High Effort Mean High High Season Start to Finish Comment Ref No. an 10 Yr. Max. Period of Record Max. Year Target
Map No. ID Type I I I I I I <td< td=""><td>Activity Catch Mean High Effort Mean High L</td></td<>	Activity Catch Mean High Effort Mean High L
Map No. ID Type	Activity Catch Mean High Effort Mean High CPU Mean High I I I I I I I I I I I I I I I I I I I
Map No. ID Type I I I I I I I I I	Activity Catch Mean High Effort Mean High CPU Mean High Activity Catch Mean High Effort Mean High CPU Mean High Activity Catch Mean High Effort Mean High CPU Mean High Activity Catch Mean High CPU Mean High High High Season Start to Finish Comment High Ref No. High Hig
Map No. ID Type I I I I I I I I I	Activity Catch Mean High Effort Mean High I + + + + + + + + + + + + + + + + + + +
Map No. ID Type I I I I I I I I I	Activity Catch Mean High Effort Mean High CPU Mean High Activity Catch Mean High Effort Mean High CPU Mean High Activity Catch Mean High Effort Mean High CPU Mean High Activity Catch Mean High CPU Mean High High High Season Start to Finish Comment High Ref No. High Hig

Appendix 6. FISS Codes

FISS Codes: Alphabetical

CODES	ACTIVITY	"SECTION"
А	Accessible by Road	Lake Info.
А	Angler Use	Management Objective 1
А	Augmented	Management Objective 2;
	C C	Species/Stock ID
А	Winter	Season
AD	Adfluvial	Species/Stock ID
AG	Agriculture	Land Use
AGU	Guides	Resource Use Info.; Harvest and Use
AH	Angler Use High	Management Objective 1
AL	Angler Use Low	Management Objective 1
AM	Angler Use Medium	Management Objective 1
AN	Anadromous	Species/Stock ID
ANG	Angling Sites	Value and Sensitivity
AR	Anadromous River	Habitat Type
AR	Restricted/Controlled Access	Lake Info.
AW	Road to Near Lake, then Walk	Lake Info.
В	Biotic Interactions	Fish Production Constraint or
Р	Craine	General Info.
B	Spring	Season
BC	Competition/Predation	Fish Production Constraint or
BCC	Compatitiva Spacia	General Info. Fish Production Constraint or
BCC	Competitive Species	General Info.
BCP	Predatory Species	Fish Production Constraint or
DOI	r redatory opecies	General Info.
BD	Beaver Dam	Obstruction
BD	Disease/Parasitism	Fish Production Constraint or
66		General Info.
BDD	Diseased Stocks	Fish Production Constraint or
		General Info.
BDP	Parasitized Stocks	Fish Production Constraint or
		General Info.
BR	Bridge	Land Use
С	Cascade	Obstruction
С	Constraint	Fish Production
		Potential Constraint
С	Summer	Season
CN	Canyon	Obstruction
COM	Commercial	Resource Use Info.; Harvest and
		Use

CV D D DOM	Culvert Dam Fall Domestic	Obstruction Obstruction Season Resource Us
		Use
E E	Fish Presence in Estuary Enhancement Activities;	Life History a Enhancemer
EB	unspecified Biological Enhancement; unspecified	Enhancemer
EBB	Fish Barrier; international	Enhancemer
EBE	Exclusion Fencing	Enhancemer
EBI	Invertebrate Introduction	Enhancemer
EBL	Lake Rehabilitation; chemical	Enhancemer
EBR	Riparian	Fish Product
EDK	Кіранан	Enhancemer
	Fish Culture Activities	
EC ECA	Fish Culture Activities	Enhancemer
	Artificial Production; unspecified	Enhancemer
ECAC	Spawning Channel	Enhancemer
ECAH	Hatchery	Enhancemer
ECAL	Hatchery on Lake	Enhancemer
ECAO	Off Channel Ponds	Enhancemer
ECAP	Rearing Pens	Enhancemer
ECN	Seminatural Production	Enhancemer
ECNB	Hatchery Broodstock	Enhancemer
ECNJ	Japanese Hatchery	Enhancemer
ECNX	Incubation Box	Enhancemer
ECS	Colonization/Stocking	Fish Product
		Enhancemer
ECSC	Colonization; species not present	Enhancemer
ECSJ	Juvenile Outplant; species present	Enhancemer
ECSP	Transplant	Enhancemer
ECST	Trap/Truck	Enhancemer
EF	Water Volume/Flow Regime	Fish Product
EH	Habitat Enhancement; unspecified	Enhancemer
EHB	Bank Stabilization	Enhancemer
EHBF	Riparian Zone Fencing	Enhancemer
EHBP	Planting	Enhancemer
EHBR	Rip Rap/Rock Work	Enhancemer
EHC	Stream Cleaning	Enhancemer
EHF	Fertilization	Enhancemer
EHM	Man Made Reef	Enhancemer
EHR	Rearing Habitat	Fish Product
EHR	Rearing Habitat Enhancement	Enhancemer
EHRE	Improve Estuary	Enhancemer
EHRI	Instream Structure Placement	Enhancemer

Season
Resource Use Info.; Harvest and
Use
Life History and Timing
Enhancement and Management
5
Enhancement and Management
Fish Production Potential;
Enhancement and Management
Fish Production Potential;
Enhancement and Management
Fish Production Potential
Enhancement and Management
Enhancement and Management Enhancement and Management
Fish Production Potential
Enhancement and Management
Enhancement and Management
Enhancement and Management

EHRL	LOD Placement	Enhancement and Management
EHRM	Marsh Create/Planting	Enhancement and Management
EHRR	Rock/Boulder Placement	Enhancement and Management
EHRS	Side Channel / Pool	Enhancement and Management
EHS	Spawning Habitat	Fish Production Potential
EHS	Spawning Habitat Enhancement	Enhancement and Management
EHSD	Destroy Spawning Habitat	Enhancement and Management
EHSG	Gravel Cleaning	Enhancement and Management
EHSP	Spawning Gravel Placement	Enhancement and Management
EHSS	Spawning Platforms	Enhancement and Management
EHST	Sediment Trap Construction/	Enhancement and Management
	Cleanout	
EO	Obstruction Removal	Fish Production Potential
EO	Barrier Modification/Obstruction	Enhancement and Management
	Removal; unspecified	
EOB	Beaver Dam Removal	Enhancement and Management
EOC	Baffle Culvert	Enhancement and Management
EOF	Fishway	Enhancement and Management
EOL	Log Jam Removal	Enhancement and Management
EOP	Tailwater or Resting Pools	Enhancement and Management
EOS	Fish Screens at Outlets/Diversions	Enhancement and Management
EW	Water Quality and Quantity	Enhancement and Management
EW	Water Quality Improvement	Fish Production Potential
EWA	Aeration	Enhancement and Management
EWC	Cold Water Release Structure	Enhancement and Management
EWD	Dam to Increase Water Level	Enhancement and Management
EWF	Flow Control	Enhancement and Management
EWS	Stream Diversion	Enhancement and Management
EWW	Warm Water Release	Enhancement and Management
F	Falls	Obstruction
F	Flow Regime	Fish Production Constraint or
•	i low roginio	General Info.
FA	Lake Access	Fish Production Constraint or
17.		General Info.
FAB	Stream Braided at Low Flow	Fish Production Constraint or
		General Info.
FAI	Intermittently Accessible	Fish Production Constraint or
174	internitientry / toocosible	General Info.
FAN	Not Accessible	Fish Production Constraint or
17.00		General Info.
FAS	Seasonally Accessible	Fish Production Constraint or
I AO	Seasonally Accessible	General Info.
FF	Flow Fluctuations	Fish Production Constraint or
11		General Info.
FFF	Flashy Flows	Fish Production Constraint or
		General Info.

FG	Groundwater Fed	Fish Production Constraint or
FIS	Sensitive Fish Stock	General Info. Value and Sensitivity
FL	Fishing Lodge/Resort	Lake Info.
FL	Fluvial	Species/Stock ID
FL	Low Flows	Fish Production Constraint or
		General Info.
FLD	Dewatering	Fish Production Constraint or
	-	General Info.
FLF	Seasonal Flow	Fish Production Constraint or
		General Info.
FLG	Fishing Lodge	Resource Use Info.;
		Harvest and Use
FLI	Intermittent Stream	Fish Production Constraint or
		General Info.
FLP	Permanent Flow	Fish Production Constraint or General Info.
FLS	Summer Low Flows	Fish Production Constraint or
I LO	Summer Low Flows	General Info.
FLW	Winter Low Flows	Fish Production Constraint or
		General Info.
FO	Forestry	Land Use
FP	Peak Flows; flooding	Fish Production Constraint or
	, G	General Info.
FPA	Floods Banks Annually	Fish Production Constraint or
		General Info.
FPF	Floods Banks Several Times Per	Fish Production Constraint or
	Year	General Info.
FPR	Floods Banks Every Several Years	Fish Production Constraint or
	Diversion Observal	General Info.
FRC	Diversion Channel	Fish Production Constraint or
FRD	Reservoir Drawdown	General Info. Fish Production Constraint or
		General Info.
FRI	Irrigation Ditch	Fish Production Constraint or
1 1 1		General Info.
FRP	Placer Lease and Claim	Fish Production Constraint or
		General Info.
FU	Water Use/Diversion	Fish Production Constraint or
		General Info.
FUF	Fully Subscribed With Licenses	Fish Production Constraint or
		General Info.
FUP	Pump Intake	Fish Production Constraint or
		General Info.
FUS	Water Storage Reservoir	Fish Production Constraint or
		General Info.

G	General Information	Fish Production
Н	Habitat Quality	Potential/Constraint Fish Production Constraint or
Н	Hatchery	General Info. Management Objective 2;
н	High Potential/Constraint	Species/Stock ID Fish Production
HA	Alienated Habitat	Potential/Constraint Fish Production Constraint or General Info.
HAB HB	Sensitive Habitat Bed/Bank Characterization	Value and Sensitivity Fish Production Constraint or
HBB	Bank/Bar Composition	General Info. Fish Production Constraint or General Info.
HBBC	Cobble Bank/Bar Composition	Fish Production Constraint or General Info.
HBBG	Gravel Bank/Bar Composition	Fish Production Constraint or General Info.
HBBM	Mud Bank/Bar Composition	Fish Production Constraint or General Info.
HBBS	Sand Bank/Bar Composition	Fish Production Constraint or General Info.
HBD	Developed Bed/Bank	Fish Production Constraint or General Info.
HBDB	Booms/Booming Ground	Fish Production Constraint or General Info.
HBDD	Dredging	Fish Production Constraint or General Info.
HBDG	Gravel Extraction / Scalping	Fish Production Constraint or General Info.
HBDP	Pier	Fish Production Constraint or General Info.
HBDR	Rip Rap	Fish Production Constraint or General Info.
HBR	Riverbed Substrate	Fish Production Constraint or General Info.
HBRC	Cobble Riverbed Substrate	Fish Production Constraint or General Info.
HBRG	Gravel Riverbed Substrate	Fish Production Constraint or General Info.
HBRM	Mud Riverbed Substrate	Fish Production Constraint or General Info.
HBRS	Sand Riverbed Substrate	Fish Production Constraint or General Info.
HBV	Aquatic Vegetation	Fish Production Constraint or

		General Info.
HBVE	Emergent Aquatic Vegetation	Fish Production Constraint or
		General Info.
HBVS	Submergent Aquatic Vegetation	Fish Production Constraint or
		General Info.
HC	Channel Stability	Fish Production Constraint or
		General Info.
HCE	Erosion / Sedimentation	Fish Production Constraint or
		General Info.
HCEB	Lateral Stream/Bank Erosion	Fish Production Constraint or
		General Info.
HCEI	Streambed Incision	Fish Production Constraint or
HCES	Streambed Sedimentation	General Info. Fish Production Constraint or
HCE3	Streambed Sedimentation	General Info.
HD	Habitat Diversity	Constraints or General Info.
HD	Hydro Dam	Obstruction
HDH	High Diversity of Habitat	Fish Production Constraint or
	Ingli Diverency of Habitat	General Info.
HDL	Low Diversity of Habitat	Fish Production Constraint or
		General Info.
HDM	Medium Diversity of Habitat	Fish Production Constraint or
	2	General Info.
HM	Waterbody Morphology	Fish Production Constraint or
		General Info.
HMW	Wetlands	Fish Production Constraint or
		General Info.
HMWI	Intermittently Flooded Wetlands	Fish Production Constraint or
		General Info.
HMWP	Permanently Flooded Wetlands	Fish Production Constraint or
HMWS	Sassanally Flooded Watlands	General Info.
11111103	Seasonally Flooded Wetlands	Fish Production Constraint or General Info.
HMWT	Tidal Wetlands	Fish Production Constraint or
1 1101 0 0 1		General Info.
HOL	Holding or Staging Location	Fish Distribution
HR	Rearing Habitat	Fish Production Constraint or
	5	General Info.
HRA	Quantity/Amount of Rearing	Fish Production Constraint or
	Habitat	General Info.
HRAH	High Quantity Rearing Habitat	Fish Production Constraint or
		General Info.
HRAL	Low Quantity Rearing Habitat	Fish Production Constraint or
		General Info.
HRAM	Medium Quantity Rearing Habitat	Fish Production Constraint or
		General Info.

HRF	Food Production	Fish Production Constraint or
HRQ	Quality of Rearing Habitat	General Info. Fish Production Constraint or General Info.
HRQH	High Quality Rearing Habitat	Fish Production Constraint or General Info.
HRQL	Low Quality Rearing Habitat	Fish Production Constraint or General Info.
HRQM	Medium Quality Rearing Habitat	Fish Production Constraint or General Info.
HS	Spawning Habitat	Fish Production Constraint or General Info.
HSA	Quantity/Amount of Spawning	Fish Production Constraint or General Info.
HSAH	High Quantity of Spawning Habitat	Fish Production Constraint or General Info.
HSAL	Low Quantity of Spawning Habitat	Fish Production Constraint or General Info.
HSAM	Medium Quantity of Spawning Habitat	Fish Production Constraint or General Info.
HSG	Groundwater Influence on Spawning Habitat	Fish Production Constraint or General Info.
HSQ	Quality of Spawning Habitat	Fish Production Constraint or General Info.
HSQH	High Gravel Quality of Spawning Habitat	Fish Production Constraint or General Info.
HSQL	Low Gravel Quality of Spawning Habitat	Fish Production Constraint or General Info.
HSQM	Medium Gravel Quality of Spawning Habitat	Fish Production Constraint or General Info.
HZ	Riparian Zone	Fish Production Constraint or General Info.
HZF	Exclusion Fencing	Fish Production Constraint or General Info.
HZV	Vegetation	Fish Production Constraint or General Info.
HZVA	Riparian Vegetation Cover 0-20%	Fish Production Constraint or General Info.
HZVB	Riparian Vegetation Cover 20-40%	Fish Production Constraint or General Info.
HZVC	Riparian Vegetation Cover	Fish Production Constraint or
HZVD	40-60% Riparian Vegetation Cover	General Info. Fish Production Constraint or
HZVE	60-80% Riparian Vegetation Cover 80-100%	General Info. Fish Production Constraint or General Info.

I	Accessible by Air	Lake Info.
' IP	Industrial Processing	Land Use
" IR	Inland River	Habitat Type
L	Fish Presence in Lower River	Life History and Timing
L	Low Potential/Constraint	Fish Production
L		Potential/Constraint
	Linear Development	
LD	Linear Development	Land Use
LL	Large Lake; ≥400 ha	Habitat Type
LU	Land Use; unspecified	Land Use
M	Accessible by Water	Lake Info.
М	Average Potential/Constraint	Fish Production
		Potential/Constraint
Μ	Management Activities; unspecified	Enhancement and Management
MA	Special Agreements With Other Agency or Concern	Enhancement and Management
ME	Environmentally Sensitive Area	Enhancement and Management
MF	MOF Recreation Site	Lake Info.
MI	Mining	Land Use
MP	Management Plan	Enhancement and Management
MR	Water Specific Angling Regulation	Enhancement and Management
MS	Biophysical Surveys; unspecified	Enhancement and Management
MSB	Biophysical Inventory/Assessment	Enhancement and Management
MSC	Creel Census	Enhancement and Management
MSF	Counting Fence	Enhancement and Management
MSM	Mark Recovery	Enhancement and Management
MSS	Fish Sampling	Enhancement and Management
MW	Maintain Walk In Status	Management Objective 1
NAT	Native	Resource Use Info.;
		Harvest and Use
NFC	No Fish Caught	Fish Distribution
NFO	No Fish Observed;	Fish Distribution
	YUKON ONLY	
NFP	No Fish Present	Fish Distribution
NS	Not Specified	Species/Stock ID
OBL	Fish Observed at this Point or	Fish Distribution
ODL	Zone	
Р	Peak	Life History and Timing
P	Potential	Fish Production Potential/Constraint
P	Preservation	Management Objective 1
' PB	Preservation/Broodstock	Management Objective 1
PD	Persistent Debris	Obstruction
PG	Preservation/Genetic Refugia	Management Objective 1
PK	Park	Lake Info.
PL	Pipeline Crossing	Land Use
PM	Placer Mining	Land Use
1 111		

PR PU PU R RD RE REA REC	Parks Preservation/Research Pump Powerline Crossing Rock Road Reserves Rearing Location Recreational	Land Use Management Objective 1 Obstruction Land Use Obstruction Land Use Land Use Fish Distribution Resource Use Info.; Value and
RS SEE SL SPE SPL SPM UD UNC	Resident High Aesthetic Values Small Lake; <400 ha Spawning in Estuary Spawning Location Major Spawning Location Urban Development Unconfirmed Siting; YUKON ONLY	Sensitivity; Harvest and Use Species/Stock ID Value and Sensitivity Habitat Type Fish Distribution Fish Distribution Fish Distribution Land Use Fish Distribution
VB	Velocity Barrier	Obstruction
VUE	Viewing	Resource Use Info.; Value and
W	Water Quality	Sensitivity; Harvest and Use Fish Production Constraint or General Info.
W	Wild	Management Objective 2; Species/Stock ID
W	Wilderness, no Road Access	Lake Info.
WA	Acidity	Fish Production Constraint or
WAH	Acidic; pH < 5.5	General Info. Fish Production Constraint or General Info.
WAL	Alkaline; pH > 8.5	Fish Production Constraint or
WAM	Medium; 5.5 < pH < 8.5	General Info. Fish Production Constraint or
	Medium, 5.5 < pri < 6.5	General Info.
WC	Turbidity/Colour	Fish Production Constraint or General Info.
WCG	Glacial Silt	Fish Production Constraint or General Info.
WCH	Humic Stained	Fish Production Constraint or General Info.
WCS	Suspended Sediments	Fish Production Constraint or General Info.
WCSL	Suspended Sediments; land use	Fish Production Constraint or General Info.
WCSN	Suspended Sediments; natural	Fish Production Constraint or

		General Info.
WD	Disturbance	Fish Production Constraint or
110	Biotarbarios	General Info.
WDC	Cattle Crossing/Watering	Fish Production Constraint or
		General Info.
WDF	Forest Fire	Fish Production Constraint or
		General Info.
WDP	Placer Mining	Fish Production Constraint or
		General Info.
WDR	Cattle Range	Fish Production Constraint or General Info.
WF	Fish Contamination	Fish Production Constraint or
VVI		General Info.
WFA	Consumption Advisory	Fish Production Constraint or
		General Info.
WFB	Bioassay Information	Fish Production Constraint or
		General Info.
WFC	Fishery Closure	Fish Production Constraint or
		General Info.
WI	Wild Indigenous	Management Objective 2;
		Species/Stock ID
WN	Nutrients	Fish Production Constraint or
WN	Wild Naturalized	General Info. Management Objective 2;
VVIN		Species/Stock ID
WNE	Eutrophic	Fish Production Constraint or
		General Info.
		General Info.
WNM	Mesotrophic	Fish Production Constraint or
		General Info.
WNO	Oligotrophic	Fish Production Constraint or
		General Info.
WO	Dissolved Oxygen	Fish Production Constraint or General Info.
WOB	BOD	Fish Production Constraint or
VVOD	BOD	General Info.
WOL	Summerkills	Fish Production Constraint or
WOL		General Info.
WOS	Gas Supersaturation	Fish Production Constraint or
	•	General Info.
WOW	Winterkills	Fish Production Constraint or
		General Info.
WP	Pollutants	Fish Production Constraint or
	A suisvilturel Durs off	General Info.
WPA	Agricultural Runoff	Fish Production Constraint or
		General Info.

WPD	Storm Drain	Fish Production Constraint or
		General Info.
WPF	Fish Kills Caused by Pollution	Fish Production Constraint or
_		General Info.
WPG	Groundwater Contamination	Fish Production Constraint or
		General Info.
WPL	Spills	Fish Production Constraint or
		General Info.
WPM	Municipal Effluent	Fish Production Constraint or
		General Info.
WPMD	Domestic Sewage Outfall	Fish Production Constraint or
		General Info.
WPML	Landfill Leachates	Fish Production Constraint or
		General Info
WPMP	Septic System Inputs	Fish Production Constraint or
		General Info
WPMS	Storm Sewer Outfall	Fish Production Constraint or
		General Info
WPMU	Underground Storage Tanks	Fish Production Constraint or
WPP	Dula Mill / Industrial Effluent	General Info
VVPP	Pulp Mill / Industrial Effluent	Fish Production Constraint or General Info
WPR	Runoff Contamination	Fish Production Constraint or
VVFR	Runon Contamination	General Info
WPS	Sediment Contamination	Fish Production Constraint or
VVFO		General Info
WPT	Toxic Waste Site	Fish Production Constraint or
VVII	Toxic Wasic Sile	General Info
WT	Temperature	Fish Production Constraint or
	l'emperatore	General Info
WTH	High Temperature	Fish Production Constraint or
•••••	ingit i omporataro	General Info
WTL	Low Temperature	Fish Production Constraint or
		General Info
Х	Log Jam	Obstruction
	U U	

Appendix 7. Use of Interim Locational Identifiers

Use of Interim Locational Identifiers

The following information on how to use Interim Locational Identifiers (ILP) was taken from the 1997 B.C. Ministry of Environment, Lands and Parks Fisheries Branch report entitled "User's Guide to the British Columbia Watershed/Waterbody Identifier System". The use of ILP is a three-step process:

- Create watershed/waterbody ILP.
- Request final watershed code / waterbody identifier from Ministry of Environment, Lands and Parks Fisheries Branch.
- Replace ILP with proper code / identifier in database.

Create Watershed/Waterbody ILP

Create Interim Locational Identifiers (ILP) for watersheds and/or waterbodies for which proper codes are unknown. The following guidelines should be followed when creating ILPs.

- IDENTIFY THE WHOLE WATERSHED (i.e. complete stream network). Provide UTMs or Locational Points (see Tables 3 and 4) for all watersheds tributary to those with an existing Watershed code. Start with the stream directly tributary to the last coded system and then add locational points for any further subsystems to this. In those situations where the map does not provide a clear indication of start and end points, such as the locations of headwaters, mouth, and lake outlets, additional information should be provided. This could include comments, map notations or additional Locational Points.
- IDENTIFY INDIVIDUAL WATERBODIES. Provide UTMs of Locational Points (see Tables 3 and 4) for all individual waterbodies, such as lakes and wetlands, requiring identification.
- CREATE AND MAINTAIN A MAP THAT ACCURATELY DEPICTS LOCATIONAL POINTS.
- ENSURE ANY INTERNAL IDENTIFICATION SYSTEM USED PROVIDES UNIQUE IDENTIFIERS WITHIN A PROJECT.
- ENSURE UNIQUENESS BETWEEN PROJECTS. Use interim identifiers such as PRJA and PRJB to distinguish between data from project "A" and data from project "B", to allow data to be managed more effectively.

There will be many situations where the "location" of the locational point or the stream which an existing code refers to may not be obvious. The most frequently encountered situations are given below and are illustrated in Figure 31.

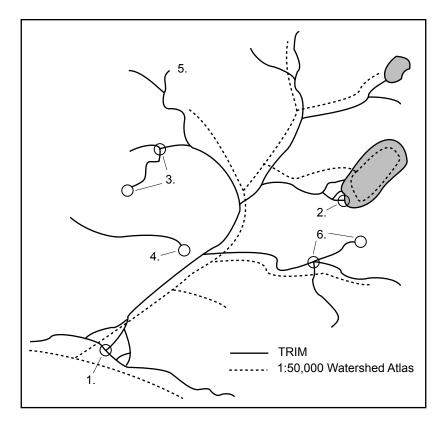


Figure 31. Example scenarios for mapping locational points.

1. Stream breaks up into many channels (e.g. delta or estuary). Place point at mouth of channel appearing to carry bulk of flow.

2. Lake has more than one outlet. Place point at channel outlet which appears to carry bulk of flow and clarify which outlet was labeled in the "Comments" column of the Watershed/Waterbody Description Datasheet. If required, provide locational point for each channel.

3. Tributary to a stream not in Watershed Atlas. Place one locational point at the confluence and a second locational point at the upstream end of the stream in question. Comment accordingly on Datasheet.

4. Stream disappears underground. Place locational point where stream disappears and comment accordingly on Datasheet.

5. The stream in question forks upstream of the end of a stream in the Watershed Atlas. Assume the channel carrying the bulk of flow is the main (i.e., parent) channel and the other channel is the tributary.

6. Two tributary streams enter parent stream at same point. Place one locational point at the mouth and a second locational point at the upstream end of the stream in question. Comment accordingly on Datasheet.

Request Final Watershed Code/Waterbody Identifier from MELP

While the use of IDPs should not delay the field data collection phase of your project, this identifier must be replaced with a final one before the information is made available to other users within the province.

To request a final identifier, a Watershed/Waterbody Description Datasheet must be completed for each waterbody that requires an interim identifier. Table 3 lists the information required to complete this datasheet. Table 4 provides an example of a completed Datasheet. It is requested that all of the fields listed in the Datasheet be completed as thoroughly as possible.

Once complete, Datasheets must be sent to the Fisheries Branch of the Ministry of Environment, Lands and Parks as soon as possible to give the Ministry sufficient time to issue the final identifiers. Both hardcopy and digital (EXCEL or compatible) versions should be submitted. Fisheries Branch will generate a watershed code / waterbody identifier for each locational point and add a column with this information to the spreadsheet. It will then be returned to the contractor. Anticipate up to a 2 - 3 month turn-around time for large requests.

Replace ILP with Proper Code/Identifier in Database

After receiving the Watershed/Waterbody Description Datasheets, MELP Fisheries Branch will analyze the information and reply with a list of actual waterbody identifiers. These will be sent to all users who created interim identifiers for those waterbodies. Once each survey team replaces the interim identifiers in their own databases, any data that was gathered about those waterbodies can be linked via this common identifier.

Table 3. Guidelines for completing the Watershed/Waterbody DescriptionDatasheet.

Locational Point	 For a watershed, stream or river the locational point is the mouth of the stream or river. For a lake or reservoir the locational point is the outlet of the lake or reservoir, where available. For a lake with no outlet (i.e. isolated lake), the locational point is the center of the lake. For a stream reach the locational point is the upstream reach break.
Map No.	: Enter the 1:20,000 BCGS map number of the locational point. Use the standard BCGS grid index numbers (e.g. 92F.097).
Project ID / Locational Pt. No.	: Record Project Identifier and a 5-digit number for the locational point being described.
NAD/UTM	: Record Datum (NAD27 or NAD83), UTM Zone and UTM coordinates (6-digit Easting, 7-digit Northing, round to 10m). DO NOT submit coordinates from other systems such as latitude/longitude.
UTM Source	: Record the source of the UTM coordinates provided. If from GPS, provide the name of the GPS system used. If from a map, define (e.g. TRIM, Forest Cover). If the point came from another source, record "Other" and name the source.
TRIM Map	: Indicate if the feature is shown correctly on the TRIM map. Record "Y" if shown correctly, "I" if shown incorrectly, or "N" if not shown.
High Level Code	: Record the first three digits of the Watershed code or the Waterbody Identifier. For example, western Vancouver island is 930, and the North Thompson drainage is 129.
Detailed Code	: Record the full 45-digit Watershed Code of parent if known.
Gazetted Name	: Record the gazetted name of the stream, river, lake or reservoir. If unnamed enter "none" on the form.
Alias	: Record the alias or local name of the feature.
Gazetted Name Downstream	: If the locational point is on a stream or lake which is unnamed, record the next gazetted downstream stream or waterbody (or the ocean). If the locational point is the mouth of an unnamed creek which flows into another unnamed creek which flows into a named stream or waterbody, use the name of the named stream.
Comments	: Record any other information which could help locate the point (optional).

MAP #	PROJECT ID	LOCATN'L POINT #	NAD	UTM ZONE	EASTING	NORTH.	UTM	TRIM FEAT.	HIGH LEVEL W'SHED CODE	DETAILED CODE OF PARENT	GAZ. NAME	ALIAS	GAZ. NAME DOWN- STREAM	COMMENTS
082K.003	NAZ/WR	00001	83	10	440298	5913654	TRIM	Y	170	170-123456- 63500-00000	Fly C.	Fish C.	Rainbow Lake	Stream in 3 channels at this point
103P.088	KISP/MB	23456	83	9	123456	1234567	GPS	Ν	470	unknown	Blue Lk.	unk.	Kispiox River	Lake has 2 outlets. Point refers to most easterly one.

Table 4. Example of a Completed Watershed/Waterbody Description Datasheet.

Appendix 8. Enhancement and Management Activity Codes

Enhancement and Management Activity Codes

ACTIVITY	CODES
Enhancement Activities (unspecified)	Е
Biological Enhancement (unspecified) Fish Barrier (international) Exclusion Fencing Invertebrate Introduction (e.g. gammarus) Lake Rehabilitation (chemical) Riparian	EB EBB EBE EBI EBL EBR
Fish Culture Activities Artificial Production (unspecified) Spawning Channel Hatchery Hatchery On Lake Off Channel Ponds Rearing Pens Seminatural Production Hatchery Broodstock Japanese Hatchery Incubation Box Colonization / Stocking Colonization (species not present) Juvenile Outplant (species present) Transplant Trap / Truck	EC ECA ECAC ECAH ECAL ECAO ECAP ECN ECNB ECNJ ECNX ECS ECSC ECSJ ECSP ECST
Habitat Enhancement (unspecified) Bank Stabilization Riparian Zone Fencing Planting Rip Rap / Rock Work Stream Cleaning Fertilization Man Made Reef Rearing Habitat Enhancement Improve Estuary Instream Structure Placement LOD Placement Marsh Create / Planting Rock/Boulder Placement Side Channel / Pool	EH EHBF EHBP EHBR EHC EHF EHR EHRE EHRI EHRL EHRR EHRR EHRS

Spawning Habitat Enhancement Destroy Spawning Habitat Gravel Cleaning Spawning Gravel Placement Spawning Platforms Sediment Trap Construction/Cleanout	EHS EHSD EHSG EHSP EHSS EHST
Barrier Modification / Obstruction Removal (unspecified) Beaver Dam Removal Baffle Culvert Fishway Log Jam Removal Tailwater or Resting Pools Fish Screens at Outlets/Diversions	EO EOB EOC EOF EOL EOP EOS
Water Quality and Quantity Aeration Cold Water Release Structure Dam to Increase Water Level Flow Control Stream Diversion Warm Water Release	EW EWA EWC EWD EWF EWS EWW
Management Activities (unspecified)	М
Special Agreements With Other Agency or Concern	MA
Environmentally Sensitive Area	ME
Management Plan	MP
Water Specific Angling Regulation	MR
Biophysical Surveys (unspecified) Biophysical Inventory/Assessment Creel Census Counting Fence Mark Recovery Fish Sampling	MS MSB MSC MSF MSM MSS

Appendix 9A. B.C. Fish Species Codes: Taxonomic Groupings

CODE	COMMON NAME		
Fish (General)			
AF	All Species		
SP	Species Present, not identified		
NFP	No Fish Present		
Sa	almonids (Salmon, Trout, Char)		
SA	Salmon (General)	Oncorhynchus spp., Salmo salar	
AO	All Salmon	Oncorhynchus spp., Salmo salar	
PK	Pink Salmon, Humpback Salmon	Oncorhynchus gorbuscha	
СМ	Chum Salmon, Dog Salmon	Oncorhynchus keta	
CO	Coho Salmon	Oncorhynchus kisutch	
SK	Sockeye Salmon	Oncorhynchus nerka	
КО	Kokanee	Oncorhynchus nerka	
СН	Chinook Salmon, Spring Salmon, King Salmon, Tyee	Oncorhynchus tshawytscha	
TR	Trout (General)	Oncorhynchus sp	
СТ	Cutthroat Trout (General)	Oncorhynchus clarki (formerly Salmo clarki)	
ACT	Anadromous Cutthroat Trout	Oncorhynchus clarki (formerly Salmo clarki)	
ССТ	Coastal Cutthroat Trout	Oncorhynchus clarki clarki (formerly Salmo clarki clarki)	
WCT	Westslope Cutthroat Trout (preferred) Yellowstone Cutthroat Trout	Oncorhynchus clarki lewisi (formerly Salmo clarki lewisi)	
RB	Rainbow Trout, Kamloops Trout	Oncorhynchus mykiss (formerly Salmo gairdneri)	
ST	Steelhead	Oncorhynchus mykiss (formerly Salmo gairdneri)	
SST	Steelhead (Summer-run)	Oncorhynchus mykiss	
WST	Steelhead (Winter-run)	Oncorhynchus mykiss	
AS	Atlantic Salmon	Salmo salar	
GB	Brown Trout, German Brown Trout	Salmo trutta	

B.C. Fish Species Codes: Taxonomic Groupings

Appendix 9A

AGB	Anadromous Brown Trout, Anadromous German Brown Trout	Salmo trutta
AC	Arctic Char	Salvelinus alpinus
BT	Bull Trout	Salvelinus confluentus
EB	Brook Trout, Eastern Brook Trout	Salvelinus fontinalis
AEB	Anadromous Eastern Brook Trout	Salvelinus fontinalis
SPK	Splake	Salvelinus fontinalis x Salvelinus namaycush
DV	Dolly Varden, Dolly Varden Char	Salvelinus malma
ADV	Anadromous Dolly Varden, Anadromous Dolly Varden Char	Salvelinus malma
LT	Lake Trout, Lake Char	Salvelinus namaycush
S	turgeon	
SG	Sturgeons (General)	Acipenser spp.
GSG	Green Sturgeon	Acipenser medirostris
WSG	White Sturgeon	Acipenser transmontanus
WSK	White Sturgeon (Kootenay River Pop)	Acipenser transmontanus Pop 1
С	od	
BB	Burbot, Freshwater Ling Cod, Ling, Loche, Lawyer	Lota lota
N	Vhitefish	
WF	Whitefish (General)	Prosopium spp., Coregonus spp., Stenodus sp.
PW	Pygmy Whitefish, Coulter's Whitefish	Prosopium coulteri
GPW	Giant Pygmy Whitefish	<i>Prosopium</i> sp., poss. subspecies of <i>Prosopium coulteri</i>
RW	Round Whitefish	Prosopium cylindraceum
MW	Mountain Whitefish, Rocky Mountain Whitefish	Prosopium williamsoni
DLW	Dragon Lake Whitefish	Coregonus Sp 1
LW	Lake Whitefish, Common Whitefish, Humpback Whitefish	Coregonus clupeaformis
BW	Broad Whitefish, Round-nosed Whitefish, Sheep-nose Whitefish	Coregonus nasus

SQ	Squanga	Coregonus sp.
CL	Lake Cisco	Coregonus artedii
CA	Arctic Cisco	Coregonus autumnalis
CS	Least Cisco	Coregonus sardinella
СВ	Bering Cisco	Coregonus laurettae
IN	Inconnu, Sheefish, "Conny"	Stenodus leucichthys
I	Lampreys	
L	Lampreys (General)	Lampetra spp.
AL	Arctic Lamprey	Lampetra japonica
RL	River Lamprey, Western Lamprey	Lampetra ayresi
LL	Lake Lamprey, Cowichan Lamprey	Lampetra macrostoma
BL	Western Brook Lamprey	Lampetra richardsoni
MCL	Morrison Creek Lamprey	Lampetra richardsoni marifaga
PL	Pacific Lamprey, Sea Lamprey	Lampetra tridentata
(Grayling	
GR	Arctic Grayling	Thymallus arcticus
(Goldeyes	
GE	Goldeye	Hiodon alosoides
l	Herrings	
SH	American Shad	Alosa sapidissima
I	Minnows	
С	Minnows (General)	many, all cyprinids
CP	Carp	Cyprinus carpio
GC	Goldfish	Carassius auratus
TC	Tench	Tinca tinca
ESC	Emerald Shiner	Notropis atherinoides
STC	Spottail Shiner	Notropis hudsonius
RSC	Redside Shiner	Richardsonius balteatus
CBC	Chub, General	
FHC	Flathead Chub	Platygobio gracilis

	Catfish	
MSU	Mountain Sucker, Northern/Plains Mountain Sucker	Catostomus platyrhyncus (formerly Pantosteus jordani)
CSU	Largescale Sucker, Coarsescale Sucker	Catostomus macrocheilus
WSU	White Sucker	Catostomus commersoni
BSU	Bridgelip Sucker, Columbia Small-scaled Sucker	Catostomus columbianus
LSU	Longnose Sucker, Fine-scaled Sucker, Northern Sucker	Catostomus catostomus
SSU	Salish Sucker	Catostomus sp.
SU	Suckers, General	Catostomus sp.
	Suckers	
FM	Fathead Minnow	Pimephales promelas
PDC	Pearl Dace, Northern Pearl Dace	Margariscus margarita (formerly Semotilus margarita)
XDC	Northern Redbelly Dace x Finescale Dace	Phoxinus eos (Cope) x Phoxinus neogaeus (Cope)
RDC	Northern Redbelly Dace	Phoxinus eos (formerly Chrosomus eos)
FDC	Finescale Dace	Phoxinus neogaeus (formerly Pfrille neogaea and Chrosomus neogaeus)
UDC	Umatilla Dace	Rhinichthys umatilla
SDC	Speckled Dace	Rhinichthys osculus
LDC	Leopard Dace	Rhinichthys falcatus
LNC	Longnose Dace	Rhinichthys cataractae
NDC	Nooksack Dace, Nooky Dace	Rhinichthys sp.
DC	Dace, General	Rhinichthys spp., Phoxinus spp.
BMC	Brassy Minnow	Hybognathus hankinsoni
CMC	Chiselmouth	Acrocheilus alutaceus
NSC	Northern Squawfish	Ptycheilus oregonensis
PCC	Peamouth Chub, Peamouth	Mylocheilus caurinus
LKC	Lake Chub	Couesius plumbeus

Catfish

ΒH Catfish, General (pref.), Bullheads

Appendix 9A

BNH	Brown Bullhead, Brown Catfish	Ameiurus nebulosus (formerly Ictalurus nebulosus)
ВКН	Black Bullhead, Black Catfish	Ameiurus melas (formerly Ictalurus melas)
P	ike	
NP	Northern Pike, Jackfish, Jack	Esox lucius
S	melts	
SM	Smelts, General	
RSM	Rainbow Smelt	Osmerus mordax
EU	Eulachon, Candlefish	Thaleichthys pacificus
PLS	Pygmy Longfin Smelt	Spirinchus spp.
LSM	Longfin Smelt	Spirincus thaleichthys
SSM	Surf Smelt	Hypomesus pretiosus
S	ticklebacks	
SB	Sticklebacks, General	
CSB	Unarmoured Stickleback	Gasterosteus sp.
SB3	Charlotte Unarmoured Stickleback	Gasterosteus sp.
SB11	Lake Sticklebacks	Gasterosteus sp.
SB1	Balkwill Lake Benthic Stickleback	Gasterosteus sp.
SB2	Balkwill Lake Limnetic Sticleback	Gasterosteus sp.
SB4	Emily Lake Benthic Stickleback	Gasterosteus sp.
SB5	Emily Lake Limnetic Stickleback	Gasterosteus sp.
SB6	Enos Lake Benthic Stickleback	Gasterosteus sp.
SB7	Enos Lake Limnetic Stickleback	Gasterosteus sp.
SB9	Hadley Lake Benthic Stickleback	Gasterosteus sp.
SB10	Hadley Lake Limnetic Stickleback	Gasterosteus sp.
SB12	Paxton Lake Benthic Stickleback	Gasterosteus sp.
SB13	Paxton Lake Limnetic Stickleback	Gasterosteus sp.
SBB	Priest Lake Benthic Stickleback	Gasterosteus sp.
SBP	Priest Lake Limnetic Stickleback	Gasterosteus sp.
GSB	Giant Black	Gasterosteus sp.
SB8	Giant Stickleback	Gasterosteus sp.

TSB	Threespine Stickleback	Gasterosteus aculeatus
BSB	Brook Stickleback	Culea inconstans
NSB	Ninespine Stickleback	Pungitius pungitius
S	Sculpins	
CC	Sculpins, General (pref.), Bullheads	Primarily Cottus spp.
CCA	Sharpnose Sculpin	Clinocottus acuticeps
COM	Tidepool Sculpin	Oligocottus maculosus
CLA	Pacific Staghorn Sculpin, Staghorn Sculpin	Leptocottus armatus
СМТ	Deepwater Sculpin	Myoxocephalus quadricornis
CCL	Cultus Lake Sculpin	Cottus sp.
CAL	Coastrange Sculpin, Aleutian Sculpin	Cottus aleuticus
CAS	Prickly Sculpin	Cottus asper
CBA	Mottled Sculpin	Cottus bairdi
CCG	Slimy Sculpin	Cottus cognatus
CCN	Shorthead Sculpin	Cottus confusus
CRH	Torrent Sculpin	Cottus rhotheus
CRI	Spoonhead Sculpin, Spoonhead Muddler	Cottus ricei
s	Sunfish/Bass	
BS	Bass / Sunfish, General	Micropterus spp., Lepomis sp., Pomoxis sp.
SMB	Smallmouth Bass, Smallmouth Black Bass	Micropterus dolomieui
LMB	Largemouth Bass, Largemouth Black Bass	Micropterus salmoides
PMB	Pumpkinseed, Sunfish, Pumpkinseed Sunfish	Lepomis gibbosus
BCB	Black Crappie, Calico Bass	Pomoxis nigromaculatus
P	Perches	
Р	Perch, General	Perca sp., Stizostedion sp.
WP	Walleye, Pike-perch, Pickerel, Dore, many others	Stizostedion vitreum
YP	Yellow Perch, American Yellow Perch, many others	Perca flavescens

	Flounders		
SFL	Starry Flounder	Platichthys stellatus	
	Troutperch		
TP	Troutperch	Percopis omiscomaycus	
	Mosquitofish		
GAM	Mosquitofish, Gambusia	Gambusia sp.	

Appendix 9B. B.C. Fish Species Codes: Alphabetical by Common Names

CODE	COMMON NAME	LATIN NAME
AD	All Anadromous Species	
AO	All Salmon	Oncorhynchus spp., Salmo salar
AF	All Species	
SH	American Shad	Alosa sapidissima
AGB	Anadromous Brown Trout, Anadromous German Brown Trout	Salmo trutta
ACT	Anadromous Cutthroat Trout	Oncorhynchus clarki (formerly Salmo clarki)
ADV	Anadromous Dolly Varden, Anadromous Dolly Varden Char	Salvelinus malma
AEB	Anadromous Eastern Brook Trout	Salvelinus fontinalis
AC	Arctic Char	Salvelinus alpinus
CA	Arctic Cisco	Coregonus autumnalis
GR	Arctic Grayling	Thymallus arcticus
AL	Arctic Lamprey	Lampetra japonica
AS	Atlantic Salmon	Salmo salar
SB1	Balkwill Lake Benthic Stickleback	Gasterosteus sp.
SB2	Balkwill Lake Limnetic Sticleback	Gasterosteus sp.
BS	Bass / Sunfish, General	Micropterus spp., Lepomis sp., Pomoxis sp.
СВ	Bering Cisco	Coregonus laurettae
BKH	Black Bullhead, Black Catfish	Ameiurus melas (formerly Ictalurus melas)
BCB	Black Crappie, Calico Bass	Pomoxis nigromaculatus
BMC	Brassy Minnow	Hybognathus hankinsoni
BSU	Bridgelip Sucker, Columbia Small-scaled Sucker	Catostomus columbianus
BW	Broad Whitefish, Round-nosed Whitefish, Sheep-nose Whitefish	Coregonus nasus
BSB	Brook Stickleback	Culea inconstans
EB	Brook Trout, Eastern Brook Trout	Salvelinus fontinalis

B.C. Fish Species Codes: Alphabetical by Common Names

BNH	Brown Bullhead, Brown Catfish	Ameiurus nebulosus (formerly <i>lctalurus nebulosus</i>)
GB	Brown Trout, German Brown Trout	Salmo trutta
BT	Bull Trout	Salvelinus confluentus
BB	Burbot, Freshwater Ling Cod, Ling, Loche, Lawyer	Lota lota
СР	Carp	Cyprinus carpio
BH	Catfish, General (pref.), Bullheads	
SB3	Charlotte Unarmoured Stickleback	Gasterosteus sp.
СН	Chinook Salmon, Spring Salmon, King Salmon, Tyee	Oncorhynchus tshawytscha
СМС	Chiselmouth	Acrocheilus alutaceus
CBC	Chub, General	
СМ	Chum Salmon, Dog Salmon	Oncorhynchus keta
ССТ	Coastal Cutthroat Trout	Oncorhynchus clarki clarki (formerly Salmo clarki clarki)
CAL	Coastrange Sculpin, Aleutian Sculpin	Cottus aleuticus
СО	Coho Salmon	Oncorhynchus kisutch
CCL	Cultus Lake Sculpin	Cottus sp.
СТ	Cutthroat Trout (General)	Oncorhynchus clarki (formerly Salmo clarki)
DC	Dace, General	Rhinichthys spp., Phoxinus spp.
СМТ	Deepwater Sculpin	Myoxocephalus quadricornis
DV	Dolly Varden, Dolly Varden Char	Salvelinus malma
DLW	Dragon Lake Whitefish	Coregonus Sp 1
ESC	Emerald Shiner	Notropis atherinoides
SB4	Emily Lake Benthic Stickleback	Gasterosteus sp.
SB5	Emily Lake Limnetic Stickleback	Gasterosteus sp.
SB6	Enos Lake Benthic Stickleback	Gasterosteus sp.
SB7	Enos Lake Limnetic Stickleback	Gasterosteus sp.
EU	Eulachon, Candlefish	Thaleichthys pacificus
FM	Fathead Minnow	Pimephales promelas

FDC	Finescale Dace	Phoxinus neogaeus (formerly Pfrille neogaea and Chrosomus neogaeus)
FHC	Flathead Chub	Platygobio gracilis
GSB	Giant Black	Gasterosteus sp.
GPW	Giant Pygmy Whitefish	<i>Prosopium</i> sp., poss. subspecies of <i>Prosopium coulteri</i>
SB8	Giant Stickleback	Gasterosteus sp.
GE	Goldeye	Hiodon alosoides
GC	Goldfish	Carassius auratus
GSG	Green Sturgeon	Acipenser medirostris
SB9	Hadley Lake Benthic Stickleback	Gasterosteus sp.
SB10	Hadley Lake Limnetic Stickleback	Gasterosteus sp.
IN	Inconnu, Sheefish, "Conny"	Stenodus leucichthys
KO	Kokanee	Oncorhynchus nerka
LKC	Lake Chub	Couesius plumbeus
CL	Lake Cisco	Coregonus artedii
LL	Lake Lamprey, Cowichan Lamprey	Lampetra macrostoma
SB11	Lake Sticklebacks	Gasterosteus sp.
LT	Lake Trout, Lake Char	Salvelinus namaycush
LW	Lake Whitefish, Common Whitefish, Humpback Whitefish	Coregonus clupeaformis
L	Lampreys (General)	Lampetra spp.
LMB	Largemouth Bass, Largemouth Black Bass	Micropterus salmoides
CSU	Largescale Sucker, Coarsescale Sucker	Catostomus macrocheilus
CS	Least Cisco	Coregonus sardinella
LDC	Leopard Dace	Rhinichthys falcatus
LSM	Longfin Smelt	Spirincus thaleichthys
LNC	Longnose Dace	Rhinichthys cataractae
LSU	Longnose Sucker, Fine-scaled Sucker, Northern Sucker	Catostomus catostomus
С	Minnows (General)	many, all cyprinids

MCL	Morrison Creek Lamprey	Lampetra richardsoni marifaga
GAM	Mosquitofish, Gambusia	Gambusia sp.
CBA	Mottled Sculpin	Cottus bairdi
MSU	Mountain Sucker, Northern/Plains Mountain Sucker	Catostomus platyrhyncus (formerly Pantosteus jordani)
MW	Mountain Whitefish, Rocky Mountain Whitefish	Prosopium williamsoni
NSB	Ninespine Stickleback	Pungitius pungitius
NFP	No Fish Present	
NDC	Nooksack Dace, Nooky Dace	Rhinichthys sp.
NP	Northern Pike, Jackfish, Jack	Esox lucius
RDC	Northern Redbelly Dace	Phoxinus eos (formerly Chrosomus eos)
XDC	Northern Redbelly Dace x Finescale Dace	Phoxinus eos (Cope) x Phoxinus neogaeus (Cope)
NSC	Northern Squawfish	Ptycheilus oregonensis
PL	Pacific Lamprey, Sea Lamprey	Lampetra tridentata
CLA	Pacific Staghorn Sculpin, Staghorn Sculpin	Leptocottus armatus
SB12	Paxton Lake Benthic Stickleback	Gasterosteus sp.
SB13	Paxton Lake Limnetic Stickleback	Gasterosteus sp.
PCC	Peamouth Chub, Peamouth	Mylocheilus caurinus
PDC	Pearl Dace, Northern Pearl Dace	Margariscus margarita (formerly Semotilus margarita)
Р	Perch, General	Perca sp., Stizostedion sp.
PK	Pink Salmon, Humpback Salmon	Oncorhynchus gorbuscha
CAS	Prickly Sculpin	Cottus asper
SBB	Priest Lake Benthic Stickleback	Gasterosteus sp.
SBP	Priest Lake Limnetic Stickleback	Gasterosteus sp.
PMB	Pumpkinseed, Sunfish, Pumpkinseed Sunfish	Lepomis gibbosus
PLS	Pygmy Longfin Smelt	Spirinchus spp.
PW	Pygmy Whitefish, Coulter's Whitefish	Prosopium coulteri
RSM	Rainbow Smelt	Osmerus mordax

RB	Rainbow Trout, Kamloops Trout	Oncorhynchus mykiss (formerly Salmo gairdneri)
RSC	Redside Shiner	Richardsonius balteatus
RL	River Lamprey, Western Lamprey	Lampetra ayresi
RW	Round Whitefish	Prosopium cylindraceum
SSU	Salish Sucker	Catostomus sp.
SA	Salmon (General)	Oncorhynchus spp., Salmo salar
CC	Sculpins, General (pref.), Bullheads	Primarily <i>Cottus</i> spp.
CCA	Sharpnose Sculpin	Clinocottus acuticeps
CCN	Shorthead Sculpin	Cottus confusus
CCG	Slimy Sculpin	Cottus cognatus
SMB	Smallmouth Bass, Smallmouth Black Bass	Micropterus dolomieui
SM	Smelts, General	
SK	Sockeye Salmon	Oncorhynchus nerka
SP	Species Present, not identified	
SDC	Speckled Dace	Rhinichthys osculus
	Ordelie	
SPK	Splake	Salvelinus fontinalis x Salvelinus namaycush
CRI	Splake Spoonhead Sculpin, Spoonhead Muddler	Salvelinus fontinalis x Salvelinus namaycush Cottus ricei
CRI	Spoonhead Sculpin, Spoonhead Muddler	Cottus ricei
CRI STC	Spoonhead Sculpin, Spoonhead Muddler Spottail Shiner	Cottus ricei Notropis hudsonius
CRI STC SQ	Spoonhead Sculpin, Spoonhead Muddler Spottail Shiner Squanga	Cottus ricei Notropis hudsonius Coregonus sp.
CRI STC SQ SFL	Spoonhead Sculpin, Spoonhead Muddler Spottail Shiner Squanga Starry Flounder	Cottus ricei Notropis hudsonius Coregonus sp. Platichthys stellatus
CRI STC SQ SFL ST	Spoonhead Sculpin, Spoonhead Muddler Spottail Shiner Squanga Starry Flounder Steelhead	Cottus ricei Notropis hudsonius Coregonus sp. Platichthys stellatus Oncorhynchus mykiss (formerly Salmo gairdneri)
CRI STC SQ SFL ST SST	Spoonhead Sculpin, Spoonhead Muddler Spottail Shiner Squanga Starry Flounder Steelhead Steelhead (Summer-run)	Cottus ricei Notropis hudsonius Coregonus sp. Platichthys stellatus Oncorhynchus mykiss (formerly Salmo gairdneri) Oncorhynchus mykiss
CRI STC SQ SFL ST SST WST	Spoonhead Sculpin, Spoonhead Muddler Spottail Shiner Squanga Starry Flounder Steelhead Steelhead (Summer-run) Steelhead (Winter-run)	Cottus ricei Notropis hudsonius Coregonus sp. Platichthys stellatus Oncorhynchus mykiss (formerly Salmo gairdneri) Oncorhynchus mykiss
CRI STC SQ SFL ST SST WST SB	Spoonhead Sculpin, Spoonhead Muddler Spottail Shiner Squanga Starry Flounder Steelhead Steelhead (Summer-run) Steelhead (Winter-run) Sticklebacks, General	Cottus ricei Notropis hudsonius Coregonus sp. Platichthys stellatus Oncorhynchus mykiss (formerly Salmo gairdneri) Oncorhynchus mykiss Oncorhynchus mykiss
CRI STC SQ SFL ST SST WST SB SG	Spoonhead Sculpin, Spoonhead Muddler Spottail Shiner Squanga Starry Flounder Steelhead Steelhead (Summer-run) Steelhead (Winter-run) Sticklebacks, General Sturgeons (General)	Cottus ricei Notropis hudsonius Coregonus sp. Platichthys stellatus Oncorhynchus mykiss (formerly Salmo gairdneri) Oncorhynchus mykiss Oncorhynchus mykiss
CRI STC SQ SFL ST SST WST SB SG SU	Spoonhead Sculpin, Spoonhead Muddler Spottail Shiner Squanga Starry Flounder Steelhead Steelhead (Summer-run) Steelhead (Winter-run) Sticklebacks, General Sturgeons (General) Suckers, General	Cottus ricei Notropis hudsonius Coregonus sp. Platichthys stellatus Oncorhynchus mykiss (formerly Salmo gairdneri) Oncorhynchus mykiss Oncorhynchus mykiss
CRI STC SQ SFL ST SST WST SB SG SU SSM	Spoonhead Sculpin, Spoonhead Muddler Spottail Shiner Squanga Starry Flounder Steelhead Steelhead (Summer-run) Steelhead (Winter-run) Sticklebacks, General Sturgeons (General) Suckers, General	Cottus ricei Notropis hudsonius Coregonus sp. Platichthys stellatus Oncorhynchus mykiss (formerly Salmo gairdneri) Oncorhynchus mykiss Oncorhynchus mykiss Catostomus sp.
CRI STC SQ SFL ST SST WST SB SG SU SSM TC	Spoonhead Sculpin, Spoonhead Muddler Spottail Shiner Squanga Starry Flounder Steelhead Steelhead (Summer-run) Steelhead (Winter-run) Sticklebacks, General Sturgeons (General) Suckers, General Surf Smelt	Cottus ricei Notropis hudsonius Coregonus sp. Platichthys stellatus Oncorhynchus mykiss (formerly Salmo gairdneri) Oncorhynchus mykiss Oncorhynchus mykiss Catostomus sp. Kaipenser spp. Catostomus sp. Hypomesus pretiosus

CRH	Torrent Sculpin	Cottus rhotheus
TR	Trout (General)	Oncorhynchus sp
TP	Troutperch	Percopis omiscomaycus
UDC	Umatilla Dace	Rhinichthys umatilla
CSB	Unarmoured Stickleback	Gasterosteus sp.
WP	Walleye, Pike-perch, Pickerel, Dore, many others	Stizostedion vitreum
BL	Western Brook Lamprey	Lampetra richardsoni
WCT	Westslope Cutthroat Trout (preferred) Yellowstone Cutthroat Trout	Oncorhynchus clarki lewisi (formerly Salmo clarki lewisi)
WF	Whitefish (General)	Prosopium spp., Coregonus spp., Stenodus sp.
WSG	White Sturgeon	Acipenser transmontanus
WSK	White Sturgeon (Kootenay River Pop)	Acipenser transmontanus Pop 1
WSU	White Sucker	Catostomus commersoni
YP	Yellow Perch, american Yellow Perch, many others	Perca flavescens

Appendix 9C. B.C. Fish Species Codes: Alphabetical by Codes

CODE	COMMON NAME	LATIN NAME
AC	Arctic Char	Salvelinus alpinus
ACT	Anadromous Cutthroat Trout	Oncorhynchus clarki (formerly Salmo clarki)
AD	All Anadromous Species	
ADV	Anadromous Dolly Varden, Anadromous Dolly Varden Char	Salvelinus malma
AEB	Anadromous Eastern Brook Trout	Salvelinus fontinalis
AF	All Species	
AGB	Anadromous Brown Trout, Anadromous German Brown Trout	Salmo trutta
AL	Arctic Lamprey	Lampetra japonica
AO	All Salmon	Oncorhynchus spp., Salmo salar
AS	Atlantic Salmon	Salmo salar
BB	Burbot, Freshwater Ling Cod, Ling, Loche, Lawyer	Lota lota
BCB	Black Crappie, Calico Bass	Pomoxis nigromaculatus
BH	Catfish, General (pref.), Bullheads	
вкн	Black Bullhead, Black Catfish	Ameiurus melas (formerly Ictalurus melas)
BL	Western Brook Lamprey	Lampetra richardsoni
BMC	Brassy Minnow	Hybognathus hankinsoni
BNH	Brown Bullhead, Brown Catfish	Ameiurus nebulosus (formerly Ictalurus nebulosus)
BS	Bass / Sunfish, General	Micropterus spp., Lepomis sp., Pomoxis sp.
BSB	Brook Stickleback	Culea inconstans
BSU	Bridgelip Sucker, Columbia Small-scaled Sucker	Catostomus columbianus
вт	Bull Trout	Salvelinus confluentus
BW	Broad Whitefish, Round-nosed Whitefish, Sheep-nose Whitefish	Coregonus nasus

B.C. Fish Species Codes: Alphabetical by Codes

С	Minnows (General)	many, all cyprinids
CA	Arctic Cisco	Coregonus autumnalis
CAL	Coastrange Sculpin, Aleutian Sculpin	Cottus aleuticus
CAS	Prickly Sculpin	Cottus asper
СВ	Bering Cisco	Coregonus laurettae
CBA	Mottled Sculpin	Cottus bairdi
CBC	Chub, General	
CC	Sculpins, General (pref.), Bullheads	Primarily Cottus spp.
CCA	Sharpnose Sculpin	Clinocottus acuticeps
CCG	Slimy Sculpin	Cottus cognatus
CCL	Cultus Lake Sculpin	Cottus sp.
CCN	Shorthead Sculpin	Cottus confusus
ССТ	Coastal Cutthroat Trout	Oncorhynchus clarki clarki (formerly Salmo clarki clarki)
СН	Chinook Salmon, Spring Salmon, King Salmon, Tyee	Oncorhynchus tshawytscha
CL	Lake Cisco	Coregonus artedii
CL CLA	Lake Cisco Pacific Staghorn Sculpin, Staghorn Sculpin	Coregonus artedii Leptocottus armatus
		-
CLA	Pacific Staghorn Sculpin, Staghorn Sculpin	Leptocottus armatus
CLA CM	Pacific Staghorn Sculpin, Staghorn Sculpin Chum Salmon, Dog Salmon	Leptocottus armatus Oncorhynchus keta
CLA CM CMC	Pacific Staghorn Sculpin, Staghorn Sculpin Chum Salmon, Dog Salmon Chiselmouth	Leptocottus armatus Oncorhynchus keta Acrocheilus alutaceus
CLA CM CMC CMT	Pacific Staghorn Sculpin, Staghorn Sculpin Chum Salmon, Dog Salmon Chiselmouth Deepwater Sculpin	Leptocottus armatus Oncorhynchus keta Acrocheilus alutaceus Myoxocephalus quadricornis
CLA CM CMC CMT CO	Pacific Staghorn Sculpin, Staghorn Sculpin Chum Salmon, Dog Salmon Chiselmouth Deepwater Sculpin Coho Salmon	Leptocottus armatus Oncorhynchus keta Acrocheilus alutaceus Myoxocephalus quadricornis Oncorhynchus kisutch
CLA CM CMC CMT CO COM	Pacific Staghorn Sculpin, Staghorn Sculpin Chum Salmon, Dog Salmon Chiselmouth Deepwater Sculpin Coho Salmon Tidepool Sculpin	Leptocottus armatus Oncorhynchus keta Acrocheilus alutaceus Myoxocephalus quadricornis Oncorhynchus kisutch Oligocottus maculosus
CLA CM CMC CMT CO COM CP	Pacific Staghorn Sculpin, Staghorn Sculpin Chum Salmon, Dog Salmon Chiselmouth Deepwater Sculpin Coho Salmon Tidepool Sculpin Carp	Leptocottus armatus Oncorhynchus keta Acrocheilus alutaceus Myoxocephalus quadricornis Oncorhynchus kisutch Oligocottus maculosus Cyprinus carpio
CLA CM CMC CMT CO COM CP CRH	Pacific Staghorn Sculpin, Staghorn Sculpin Chum Salmon, Dog Salmon Chiselmouth Deepwater Sculpin Coho Salmon Tidepool Sculpin Carp Torrent Sculpin	Leptocottus armatus Oncorhynchus keta Acrocheilus alutaceus Myoxocephalus quadricornis Oncorhynchus kisutch Oligocottus maculosus Cyprinus carpio Cottus rhotheus
CLA CM CMC CMT CO COM CP CRH CRI	Pacific Staghorn Sculpin, Staghorn Sculpin Chum Salmon, Dog Salmon Chiselmouth Deepwater Sculpin Coho Salmon Tidepool Sculpin Carp Torrent Sculpin Spoonhead Sculpin, Spoonhead Muddler	Leptocottus armatus Oncorhynchus keta Acrocheilus alutaceus Myoxocephalus quadricornis Oncorhynchus kisutch Oligocottus maculosus Cyprinus carpio Cottus rhotheus Cottus ricei
CLA CM CMC CMT CO COM CP CRH CRI CS	Pacific Staghorn Sculpin, Staghorn Sculpin Chum Salmon, Dog Salmon Chiselmouth Deepwater Sculpin Coho Salmon Tidepool Sculpin Carp Torrent Sculpin Spoonhead Sculpin, Spoonhead Muddler Least Cisco	Leptocottus armatus Oncorhynchus keta Acrocheilus alutaceus Myoxocephalus quadricornis Oncorhynchus kisutch Oligocottus maculosus Cyprinus carpio Cottus rhotheus Cottus ricei
CLA CM CMC CMT CO COM CP CRH CRI CS CSB	Pacific Staghorn Sculpin, Staghorn Sculpin Chum Salmon, Dog Salmon Chiselmouth Deepwater Sculpin Coho Salmon Tidepool Sculpin Carp Torrent Sculpin Spoonhead Sculpin, Spoonhead Muddler Least Cisco Unarmoured Stickleback	Leptocottus armatus Oncorhynchus keta Acrocheilus alutaceus Myoxocephalus quadricornis Oncorhynchus kisutch Oligocottus maculosus Cyprinus carpio Cottus rhotheus Cottus ricei Coregonus sardinella Gasterosteus sp.
CLA CM CMC CMT CO COM CP CRH CRI CS CSB CSU	Pacific Staghorn Sculpin, Staghorn Sculpin Chum Salmon, Dog Salmon Chiselmouth Deepwater Sculpin Coho Salmon Tidepool Sculpin Carp Torrent Sculpin Spoonhead Sculpin, Spoonhead Muddler Least Cisco Unarmoured Stickleback	Leptocottus armatus Oncorhynchus keta Acrocheilus alutaceus Myoxocephalus quadricornis Oncorhynchus kisutch Oligocottus maculosus Cyprinus carpio Cottus rhotheus Cottus ricei Coregonus sardinella Gasterosteus sp. Catostomus macrocheilus

DLW	Dragon Lake Whitefish	Coregonus Sp 1
DV	Dolly Varden, Dolly Varden Char	Salvelinus malma
EB	Brook Trout, Eastern Brook Trout	Salvelinus fontinalis
ESC	Emerald Shiner	Notropis atherinoides
EU	Eulachon, Candlefish	Thaleichthys pacificus
FDC	Finescale Dace	Phoxinus neogaeus (formerly Pfrille neogaea and Chrosomus neogaeus)
FHC	Flathead Chub	Platygobio gracilis
FM	Fathead Minnow	Pimephales promelas
GAM	Mosquitofish, Gambusia	Gambusia sp.
GB	Brown Trout, German Brown Trout	Salmo trutta
GC	Goldfish	Carassius auratus
GE	Goldeye	Hiodon alosoides
GPW	Giant Pygmy Whitefish	<i>Prosopium</i> sp., poss. subspecies of <i>Prosopium coulteri</i>
GR	Arctic Grayling	Thymallus arcticus
GSB	Giant Black	Gasterosteus sp.
GSG	Green Sturgeon	Acipenser medirostris
IN	Inconnu, Sheefish, "Conny"	Stenodus leucichthys
КО	Kokanee	Oncorhynchus nerka
L	Lampreys (General)	Lampetra spp.
LDC	Leopard Dace	Rhinichthys falcatus
LKC	Lake Chub	Couesius plumbeus
LL	Lake Lamprey, Cowichan Lamprey	Lampetra macrostoma
LMB	Largemouth Bass, Largemouth Black Bass	Micropterus salmoides
LNC	Longnose Dace	Rhinichthys cataractae
LSM	Longfin Smelt	Spirincus thaleichthys
LSU	Longnose Sucker, Fine-scaled Sucker, Northern Sucker	Catostomus catostomus
LT	Lake Trout, Lake Char	Salvelinus namaycush

LW	Lake Whitefish, Common Whitefish, Humpback Whitefish	Coregonus clupeaformis
MCL	Morrison Creek Lamprey	Lampetra richardsoni marifaga
MSU	Mountain Sucker, Northern/Plains Mountain Sucker	Catostomus platyrhyncus (formerly Pantosteus jordani)
MW	Mountain Whitefish, Rocky Mountain Whitefish	Prosopium williamsoni
NDC	Nooksack Dace, Nooky Dace	Rhinichthys sp.
NFP	No Fish Present	
NP	Northern Pike, Jackfish, Jack	Esox lucius
NSB	Ninespine Stickleback	Pungitius pungitius
NSC	Northern Squawfish	Ptycheilus oregonensis
Р	Perch, General	Perca sp., Stizostedion sp.
PCC	Peamouth Chub, Peamouth	Mylocheilus caurinus
PDC	Pearl Dace, Northern Pearl Dace	Margariscus margarita (formerly Semotilus margarita)
PK	Pink Salmon, Humpback Salmon	Oncorhynchus gorbuscha
PL	Pacific Lamprey, Sea Lamprey	Lampetra tridentata
PLS	Pygmy Longfin Smelt	Spirinchus spp.
PMB	Pumpkinseed, Sunfish, Pumpkinseed Sunfish	Lepomis gibbosus
PW	Pygmy Whitefish, Coulter's Whitefish	Prosopium coulteri
RB	Rainbow Trout, Kamloops Trout	Oncorhynchus mykiss (formerly Salmo gairdneri)
RDC	Northern Redbelly Dace	Phoxinus eos (formerly Chrosomus eos)
RL	River Lamprey, Western Lamprey	Lampetra ayresi
RSC	Redside Shiner	Richardsonius balteatus
RSM	Rainbow Smelt	Osmerus mordax
RW	Round Whitefish	Prosopium cylindraceum
SA	Salmon (General)	Oncorhynchus spp., Salmo salar
SB	Sticklebacks, General	
SB1	Balkwill Lake Benthic Stickleback	Gasterosteus sp.
SB2	Balkwill Lake Limnetic Sticleback	Gasterosteus sp.

SB3	Charlotte Unarmoured Stickleback	Gasterosteus sp.
SB4	Emily Lake Benthic Stickleback	Gasterosteus sp.
SB5	Emily Lake Limnetic Stickleback	Gasterosteus sp.
SB6	Enos Lake Benthic Stickleback	Gasterosteus sp.
SB7	Enos Lake Limnetic Stickleback	Gasterosteus sp.
SB8	Giant Stickleback	Gasterosteus sp.
SB9	Hadley Lake Benthic Stickleback	Gasterosteus sp.
SB10	Hadley Lake Limnetic Stickleback	Gasterosteus sp.
SB11	Lake Sticklebacks	Gasterosteus sp.
SB12	Paxton Lake Benthic Stickleback	Gasterosteus sp.
SB13	Paxton Lake Limnetic Stickleback	Gasterosteus sp.
SBB	Priest Lake Benthic Stickleback	Gasterosteus sp.
SBP	Priest Lake Limnetic Stickleback	Gasterosteus sp.
SDC	Speckled Dace	Rhinichthys osculus
SFL	Starry Flounder	Platichthys stellatus
SG	Sturgeons (General)	Acipenser spp.
SH	American Shad	Alosa sapidissima
SK	Sockeye Salmon	Oncorhynchus nerka
SM	Smelts, General	
SMB	Smallmouth Bass, Smallmouth Black Bass	Micropterus dolomieui
SP	Species Present, not identified	
SPK	Splake	Salvelinus fontinalis x Salvelinus namaycush
SQ	Squanga	Coregonus sp.
SSM	Surf Smelt	Hypomesus pretiosus
SST	Steelhead (Summer-run)	Oncorhynchus mykiss
SSU	Salish Sucker	Catostomus sp.
ST	Steelhead	Oncorhynchus mykiss (formerly Salmo gairdneri)
STC	Spottail Shiner	Notropis hudsonius
SU	Suckers, General	Catostomus sp.
ТС	Tench	Tinca tinca
TP	Troutperch	Percopis omiscomaycus

TR	Trout (General)	Oncorhynchus sp
TSB	Threespine Stickleback	Gasterosteus aculeatus
UDC	Umatilla Dace	Rhinichthys umatilla
WCT	Westslope Cutthroat Trout (preferred) Yellowstone Cutthroat Trout	Oncorhynchus clarki lewisi (formerly Salmo clarki lewisi)
WF	Whitefish (General)	Prosopium spp., Coregonus spp., Stenodus sp.
WP	Walleye, Pike-perch, Pickerel, Dore, many	Stizostedion vitreum
WSG	others White Sturgeon	Acipenser transmontanus
WSK	White Sturgeon (Kootenay River Pop)	Acipenser transmontanus Pop 1
WST	Steelhead (Winter-run)	Oncorhynchus mykiss
WSU	White Sucker	Catostomus commersoni
XDC	Northern Redbelly Dace x Finescale Dace	Phoxinus eos (Cope) x Phoxinus neogaeus (Cope)
YP	Yellow Perch, american Yellow Perch, many others	Perca flavescens

Appendix 10. Activity Codes for Constraints of Fish Production or General Information

Activity Codes for Constraints on Fish Production or General Information

ACTIVITY	CODES
Biotic Interactions	В
Competition / Predation	BC
Competitive Species	BCC
Predatory Species	BCP
Disease / Parasitism	BD
Diseased Stocks	BDD
Parasitized Stocks	BDP
Flow Regime	F
Lake Access (for migratory fish see "Obstructions") Intermittently Accessible Not Accessible Seasonally Accessible	FA FAI FAN FAS
Flow Fluctuations	FF
Flashy Flows	FFF
Groundwater Fed	FG
Low Flows	FL
Dewatering	FLD
Seasonal Flow	FLF
Intermittent Stream	FLI
Permanent Flow	FLP
Summer Low Flows	FLS
Winter Low Flows	FLW
Peak Flows (flooding)	FP
Floods Banks Annually	FPA
Floods Banks Several Times Per Year	FPF
Floods Banks Every Several Years	FPR
Water Use/Diversion (change with 50K)	FU
Stream Braided at Low Flow	FAB
Diversion Channel	FRC
Reservoir Drawdown	FRD
Irrigation Ditch	FRI
Placer Lease/Claim	FRP
Fully Subscribed With Licenses	FUF
Pump Intake	FUP
Water Storage Reservoir	FUS

Habitat Quality	Н
Alienated Habitat	HA
Bed/Bank Characterization Bank/Bar Composition Cobble Gravel Mud Sand Developed Booms / Booming Ground Dredging Gravel Extraction / Scalping Pier Rip Rap Riverbed Substrate Cobble Gravel Mud Sand Aquatic Vegetation Emergent Submergent	HB HBBC HBBG HBBM HBBS HBD HBDB HBDD HBDB HBDD HBDR HBRC HBRC HBRG HBRS HBV HBVE HBVS
Channel Stability	HC
Erosion / Sedimentation	HCE
Lateral Stream/Bank Erosion	HCEB
Streambed Incision	HCEI
Streambed Sedimentation	HCES
Habitat Diversity (pool, riffle, woody debris)	HD
High Diversity	HDH
Low Diversity	HDL
Medium Diversity	HDM
Waterbody Morphology	HM
Wetlands (bog, slough, marsh, swamp)	HMW
Intermittently Flooded	HMWI
Permanently Flooded	HMWP
Seasonally Flooded	HMWS
Tidal	HMWT
Rearing Habitat	HR
Quantity / Amount	HRA
High	HRAH
Low	HRAL
Medium	HRAM

Food Production	hrf
Quality	hrq
High	hrqh
Low	hrql
Medium	hrqm
Spawning Habitat Quantity / Amount High Low Medium Groundwater Influence Quality High Gravel Quality Low Gravel Quality Medium Gravel Quality	HS HSAH HSAL HSAM HSG HSQ HSQH HSQL HSQM
Riparian Zone Exclusion Fencing Vegetation Riparian Vegetation Cover 0-20% Riparian Vegetation Cover 20-40% Riparian Vegetation Cover 40-60% Riparian Vegetation Cover 60-80% Riparian Vegetation Cover 80-100%	HZ HZF HZVA HZVB HZVC HZVD HZVE
Water Quality	W
Acidity	WA
Acidic (pH < 5.5)	WAH
Alkaline (pH > 8.5)	WAL
Medium (5.5 < pH > 8.5)	WAM
Turbidity / Colour	WC
Glacial Silt	WCG
Humic Stained	WCH
Suspended Sediments	WCS
Suspended Sediment (land use)	WCSL
Suspended Sediments (natural)	WCSN
Disturbance	WD
Cattle Crossing/Watering	WDC
Forest Fire	WDF
Placer Mining	WDP
Cattle Range	WDR

Fish Contamination	WF
Consumption Advisory	WFA
Bioassay Information	WFB
Fishery Closure	WFC
Nutrients	WN
Eutrophic	WNE
Mesotrophic	WNM
Oligotrophic	WNO
Dissolved Oxygen	WO
BOD	WOB
Summerkills	WOL
Gas Supersaturation	WOS
Winterkills	WOW
Pollutants	WP
Agricultural Runoff	WPA
Storm Drain	WPD
Fish Kills Caused by Pollution	WPF
Groundwater Contamination	WPG
Spills	WPL
Municipal Effluent	WPMD
Domestic Sewage Outfall	WPMD
Landfill Leachates	WPML
Septic System Inputs	WPMD
Storm Sewer Outfall	WPMU
Underground Storage Tanks	WPMU
Pulp Mill / Industrial Effluent	WPP
Runoff Contamination	WPR
Sediment Contamination	WPS
Toxic Waste Site	WPT
Temperature	WT
High Temperature	WTH
Low Temperature	WTL

Appendix 11. Standards for Referencing Information Sources

Standards for Referencing Information Sources

A proper reference or citation contains sufficient information to establish that the reference is unique and to enable the reader to access that reference. The general format is:

Author (s) / Editors (s) / Corporation (s) / Institution (s) / Agency (ies). Year. Title. Auxiliary information. Name and location of publisher <u>or</u> name, volume, and issue of journal. Number of pages.

There will be departures from this format. In some cases, such as memoranda, additional information can be provided. Details regarding formats are given below and are followed by a section of examples.

AUTHOR(S) / EDITOR(S) / CORPORATION(S) / INSTITUTION(S) / AGENCY(IES)

The primary reference is to the author(s) of publications, reports, memoranda, etc. The first author's last name is written first, followed by his/her initials and the initials and last names of all additional authors. Use the name(s) of author(s) of government, consultant and other reports when these are indicated on the reports. When the author(s) name(s) is/are not given use the name of the institute or agency responsible for the report. If a document was written by an unknown author which was not associated with a government or consulting office, write "Anonymous".

If the referenced document, such as a paper or chapter, is contained within a larger document, such as a symposium or book, the name(s) of the author(s) is/are written first, followed by the date of publication, the title and the page numbers of the document. The name(s) of the editor(s) of the larger document within which the referenced document is contained are then written after the underlined word In (see "Books and Parts of Books" in the section of examples).

The name(s) of author(s) / editor(s) / corporation(s) / insitution(s) / agency(ies) are followed by a period.

YEAR

The year of publication follows the name of the author or institution. If the date is not given, the title of the publication follows the name of the author or institution. If the document has not yet been published or released, the abbreviation "In prep" is placed in parentheses after the title.

TITLE

The title of the referenced document is written in lower case letters except for the first word and proper nouns. Scientific Latin names are italisized.

The title of books or other documents within which the reference document is contained are written with the same rules as for the referenced document. These titles are written after the underlined word <u>In</u> and the name(s) of the publications editor(s).

NAME AND LOCATION OF PUBLISHER OR NAME, VOLUME, AND ISSUE OF JOURNAL

For documents printed by a publisher, write the name of the publisher, the city of publication and the province, state or country of publication. If the city of publication is well-known the province, state or country of publication can be omitted.

For journals, write the abbreviations listed in the World List of Periodicals. If a journal has both a volume and an issue number, cite both.

The reference must include the catalogue or call number of the publication if this is normally used by the government agency or institute issuing the publication (see "Occasional Publications" in the section of examples).

For citations of consultant reports write "Prepared by", the name of the consulting firm, the word "for" and the client for whom the report was prepared (see "Consultant Reports" in the section of examples).

NUMBER OF PAGES

At the end of the citation indicate the number of pages of the reference by writing the numerical value followed by "pp.". If the reference is found within a larger document indicate the page numbers of the reference by writing "pp." and then the range of pages. Write this information immediately following the title of the reference (see "Books and Parts of Books" in the section of examples).

Examples of Referencing Formats

JOURNALS

- a) Fisher, D.O., and G.S. Davies. 1973. An approach to assessing environmental impacts. J. Env. Mgmt. 1:207-227.
- b) Stewart, R.W., and J.R. Bider. 1974. Reproduction and survival of ditchdwelling muskrats in southern Quebec. Can. Field Nat. 88(4):420-436.

BOOKS AND PARTS OF BOOKS

- a) Williams, E.J. 1959. Regression analysis. John Wiley and Sons Inc., New York. 214 pp.
- b) Munn, R.E. (ed.). 1975. Environmental impact assessment: principles and procedures. SCOPE Report 5. SCOPE Secretariat, Paris. 160 pp.
- c) Widman, G.L. 1977. Environmental law and mining. Pp. 97-100 <u>In</u> J.L. Thames (ed.). Reclamation and use of disturbed land in the southwest. Univ. Arizona Press, Tucson. 682 pp.
- d) Anonymous. 1977. The milepost (All-the north travel guide). Alaska Northwest Publ. Co., Anchorage. 498 pp.

OCCASIONAL PUBLICATIONS

- a) Walters, C.J., R. Hilborn, E. Ogus, R.M. Pererman, and J.M. Stander. 1974. Development of a simulation model of mallard duck populations. Canadian Wildlife Service Occ. Paper No. 20. Information Canada Cat. CW69-1/20. 34 pp.
- b) Canadian Wildlife Service. 1973. Red Fox. Hinterland Who's Who Services. Information Canada Cat. CW69-4/5.
- c) Ross, J.H. 1974. Quantitative aids to environmental assessment. Lands Directorate, Environment Canada Occ. Paper No. 3. 31 pp.

GOVERNMENT REPORTS

- a) Lysyk, K.M., Edith E. Bohmer, and W.L. Phelps. 1977. Alaska Highway pipeline inquiry. Supply and Services Canada, Ottawa. 171 pp.
- b) British Columbia Resource Analysis Branch. 1977. Aquatic system inventory and analysis. Victoria. 53 pp.

- c) Water Survey of Canada. 1974. Historical streamflow summary, British Columbia: to 1973. Ottawa. 694 pp.
- d) Water Quality Branch, Environment Canada. 1974. Water quality data, British Columbia: 1961-1971. Ottawa.
- e) Smith, I. 1969. The effects of the Libby Dam upon wildlife resources of the east and west Kootenay. Wildl. Mgmt. Div. Rep., British Columbia Fish and Wildlife Branch, Victoria.
- f) Linzon, S.N. 1973. How air pollution affects vegetation. Ontario Ministry of Environment, Toronto. 14 pp.

CONSULTANT REPORTS

- a) Environmental Research and Technology Inc. 1977. Air quality and climatic effects of the proposed Hat Creek project. Appendix E: climatic review.
 E.R.T. Document P-5074. Westlake Village, California. ii + 81 pp.
- b) Hubbard, W.F., and M.A.M. Bell. 1977. Reclamation of lands disturbed by mining in mountainous and northern areas: a synoptic bibliography and review relevant to British Columbia and adjacent areas. Biocon Research Ltd., Victoria, B.C. 250 pp. + addenda.
- c) Olmsted, W.R., M. Whelan, and G.A. Vigers. 1980. 1979 investigations of fall spawning chinook salmon (*Oncorhyncus tshawytscha*) in Nechako and Quesnel/Horsefly rivers, B.C. Prepared by E.V.S. Consultants Ltd., North Vancouver for Department of Fisheries and Oceans, Fisheries Operations. January, 1980. xiii + 85 pp. + appendices I to VIII.

THESES AND DISSERTATIONS

 a) Gunn, J.M. 1976. Algae as an energy source for the omnivorous bullhead *lctalutus nebulosus* (le Seuer) on the Ottawa River. M.Sc. thesis, Univ. Ottawa. 88 pp.

UNPUBLISHED MEMORANDA, LETTERS, PAPERS AND DATA

- a) Blachut, S. 1986. Nechako brainstorming session. Memo from S. Blachut, Dept. of Fish. and Oceans to distribution within Dept. of Fish and Oceans. Privileged. File 5430-85-k95. March 7. 13 pp.
- b) Bates, D.V. 1977. Comments on report on public health considerations relative to the Hat Creek project. Memo from consultant to Ebasco Services to Canada Ltd., Dec. 1. 7 pp. + addenda.

- c) O'Riordan, J. 1977. B.C. Hydro Hat Creek development. Memo from Environment and Land Use Committee Secretariat to Coal Guidelines Steering Committee, Nov. 11. 1 p.
- d) British Columbia Parks Branch. 1977. Unpublished park use data. Victoria.
- e) Stewart, A.C. 1975. Winter survey report 1974/75. Unpublished report to Resource Analysis Unit, Environment and Land Use Committee Secretariat, Victoria. 7 pp.
- f) Laycock, A.H. 1970. American attitudes concerning Canadian water. Unpublished paper presented to the Albert Geographical Society. Edmonton. 8 pp.

NEWSPAPER AND MAGAZINES

- a) Vancouver Sun. 1977. Flight against Kootenay River diversion grown. Wed. Dec. 14. Page A-18.
- b) Western Miner. 1977. New sinking technique used for gypsum mine shaft. November 1977. Pages 28, 30.

MAPS

- a) British Columbia Department of Mines and Petroleum Resources. 1973. Mineral deposit and land-use map. 1:250,000. Victoria.
- b) Canada Map Office, Department of Energy, Mines and Resources. 1976. Elko mapsheet No. 82 G/6. Overprinted. 1:50,000. Ottawa.

PERSONAL COMMUNICATIONS

- a) Strang, R.M. 1977. Faculty of Forestry, University of B.C. Personal communication.
- b) Alderdice, D.F. 1986. Fish Culture Research, Pacific Biological Station, Dept. of Fish. and Oceans. Nanaimo, B.C. Personal communication.